





# ICHARM Activity Report FY2014-2015

for the 2<sup>nd</sup> ICHARM Governing Board on 3<sup>rd</sup> March, 2016

International Centre for Water Hazard and Risk Management under the auspices of UNESCO (ICHARM),
Public Works Research Institute (PWRI), Japan

### **ICHARM Activity Report FY2014-2015**

#### Contents

A	. IC	HARM Activities in FY 2014	-1-
1.	Ne	ew directorship	
2.	Res	earch —Innovative Research—	-1-
	2.1	Grant research	
	2.2	MEXT-led Program for Risk Information on Climate Change	
	2.3	JSCE Best Paper Award	
	2.4	16th Infrastructure Technology Development Award	
3.	Сар	pacity Building	-2-
	3.1	Doctoral program: Disaster Management	
	3.2	Master's program: Water-related Disaster Management Course	of Disaster
	Mar	nagement Policy Program	
	3.3	FY2014 JICA Training Program: Capacity Development for	Flood Risk
	Mar	nagement	
	3.4	IFAS local workshops and lectures	
	3.5	Joint training for Malaysian experts	
	3.6	Follow-up seminar in Indonesia	
	3.7	Internship	
4.	Info	ormation Networking	-6-
	4.1	Contribution to Typhoon Committee: 47th session of the Typhoon C	ommittee in
	Tha	iland	
	4.2	Visit by Directorate General of Water Resources Indonesia	
	4.3	Information-sharing meeting with the Bangladeshi Ministry of Disa	ster
	Mar	nagement and Relief	
	4.4	21st Session of the IHP Intergovernmental Council	
	4.5	Side event of the 6th Asian Ministerial Conference on Disaster Ris	k Reduction
	(SE	3)	
	4.6	ICFM6 in Brazil	

	4.7	Visit by Iranian ambassador and RCUWM director				
	4.8	Participation in a UNSGAB meeting				
	4.9	Visit by Vietnam IT experts				
	4.10	0 Visit by a minister from Uttar Pradesh State in India				
	4.11	Second joint project team meeting of Sentinel Asia Step 3				
	4.12	Workshop in Myanmar				
	4.13	Visit by the Federation of Thai Industries (FTI) member companies				
	4.14	Visit by Iranian parliamentary delegates				
	4.15	Visit by delegates from Asian countries				
	4.16	Visit to the Ministry of Public Works and Housing, Indonesia				
	4.17	PAGASA-UNESCO seminar in the Philippines				
	4.18	Visit by UNESCO officials				
	4.19	Third UN World Conference on Disaster Risk Reduction				
5.	5. Local Practices					
	5.1	UNESCO Pakistan project				
	5.2	ADB Myanmar project (TA8456)				
	5.3	Introduction of Auto IFAS in the Philippines (ADB TA8074-REG)				
6.	Outi	reach	-17-			
	6.1	International symposium by ICHARM and GRIPS				
	6.2	ICHARM Open Day 2014				
	6.3	JAXA Talk Event				
	6.4	Online publicity and newsletters				
	6.5	ICHARM R&D Seminars				

В. 1	ICHARM Activity in FY 2015	-23-
1. 5	Special Topics	
1.1	1 MOU with NIED	
1.2	2 ICHARM Director honored the Science Award	
1.3	3 Dr. Miyamoto presented with the PWRI President's Award	
2 1	Research – Innovative Research –	-24-
2. 1		21
2.2		
	2.2.1 Symposium on climate change impact and adaptation in water-related disaste	ers
	2.2.2 Meeting with the Ministry of Public Works and Housing, Indonesia	-10
	3 Research and International collaboration on discharge observation	
	2.3.1 Discharge measurement workshop in the Shinano River	
	2.3.2 30th ISO/TC113 meeting in Tokyo	
	2.3.3 Overseas river investigations	
2.4	4 On-site investigation in flood-ravaged Joso City, Japan	
2.5	5 Technical advice on the SAFE prototype project	
3. (	Capacity Building	-28-
3.1	1 Doctoral degree program "Disaster Management Program"	
3.2	2 Master's degree program "Disaster Management Policy Program - Water-relat	ed Disaster
M	anagement"	
3.3	3 Short-term Training Programs	
	3.3.1 FY2015 JICA Training Program: Capacity Development for Flood Risk Man	agement
	3.3.2 International summer program with Tokyo University	
3.4	4 IFAS on-site workshops	
	3.4.1 IFAS training in Viet Nam	
3.5	5 Internship	
4. ]	Information Network	-32-
4.]	1 7th World Water Forum	
4.2	2 International Flood Initiative	
	4.2.1 Collaborative Research with BfG	
	4.2.2 Joint IFI/IDI session at the UNESCO 70th anniversary symposium	
4.3	3 Visitors to ICHARM	

- 4.3.2 Visit by secretary-general II of Malaysia's Education Ministry
- 4.3.3 Visit by Taiwan Vice Minister
- 4.4 Participation in international conferences
  - 4.4.1 Contribution to Expert Meeting on Developing Indicators for Disaster Risk Reduction by UNISDR
  - 4.4.2 Workshop on Risks and Impacts on Floods from Extreme Events in ASEAN Countries
  - 4.4.3 Workshop on "Strengthening Water Partnerships for Climate Change and Disaster Risk Management"
  - 4.4.4 4th Conference of the Taiwan Integrated Research Programme on Climate Change Adaptation Technology
  - 4.4.5 Technical session at the 2nd UN Special Thematic Session on Water and Disasters
  - 4.4.6 ICHARM contributed the UNESCO ENHANS project in South America
- 4.5 Typhoon Committee
- 5. Local Practices -40-
  - 5.1 UNESCO Pakistan project: Phase 2
  - 5.2 ADB Myanmar project (TA8456): Transformation of Urban Management
- 6. Outreach -43-
  - 6.1 ICHARM Open Day joined by local high school students
  - 6.2 ICHARM R&D Seminar
  - 6.3 ICHARM Newsletters

Annex 1 List of Number of Alumni

Annex 2 Publication List

Annex 3 UNESCO-related activities

#### A. ICHARM Activities in FY2014

#### 1. New directorship

On October 1, 2014, Professor of Tokyo University Toshio Koike became the second director of ICHARM after Professor Emeritus of Yamanashi University Kuniyoshi Takeuchi. Professor Takeuchi stepped down from the director position on the same day after eight and half years since the official establishment of ICHARM, and became the advisor of ICHARM.



Photo-A.1 New Director Toshio Koike

#### 2. Research —Innovative Research—

#### 2.1 Grant research

In 2014, ICHARM conducted a series of research in collaboration with other institutes and organizations both in Japan and overseas to observe and assess the risk of floods due to rainfall and contribute the results to risk management in planning and implementing appropriate measures. Six research tasks were designed and conducted under three project research schemes in the grant research category. The three project research schemes were: 1. Technological development for the prevention and mitigation of intensified water-related disaster damage due to climate change and other factors; 5. Study on technologies for the efficient use of information on disaster prevention and disaster damage; and 10. Understanding of the basin-scale behavior of substances and water-quality management technologies. The six research tasks under those schemes were: study on the impact of global warming on floods and droughts with uncertainty considerations; study on flood forecasting for extremely fast water-level increase; study on technologies for the effective use of information on disaster prevention and disaster damage; development of a basic system to support comprehensive flood and water resources management; development of satellite-based technologies to assess flood inundation area, damage and hydraulic quantity; and study on the basin-scale behavior of substances.

#### 2.2 MEXT-led Program for Risk Information on Climate Change

Since 2012, ICHARM has participated in MEXT-led Program for Risk Information on Climate Change. The purpose of our task in this program is to make quantitative estimates, including uncertainty, on changes of water-related disaster risks such as floods and droughts in selected vulnerable river basins and to evaluate socio-economic impacts due to such changes.

In 2014, we took on the development of basic technologies for basin-scale impact assessment. In this research task, we performed physical downscaling of GCM data and projected future changes in rainfall at the basin scale.

We also conducted flood impact assessment for selected river basins in Asia. In the case of the Solo River basin in Indonesia, we employed the RRI model to analyze the relationship among rainfall, discharge and inundation and carry out frequency analysis on discharge and inundation, using different rainfall data from actual observation and MRI-AGCM3.2S (for the present and future climate conditions). In the case of the lower Mekong River basin, we also employed the RRI model with rainfall from APHRODITE and confirmed the reproducibility of the RRI model for the discharge within the basin. We also analyzed the response relationship between rainfall and inundation in the Chao Phraya River basin, using the RRI model with the rainfall from MRI-AGCM3.2S for the future climate condition and potential evapotranspiration calculated from meteorological factors.

Additionally, we performed flood and drought risk assessment at the basin scale. Drought impact was assessed for the Pampanga River basin, using the BTOP model for runoff forecasting simulation. The duration and depth of inundation were also assessed for the same basin, using the RRI model and assuming different scales of flood (the 2011 flood, a 50-year flood and a 100-year flood).

Furthermore, we conducted on-site investigations for the river basins of Mekong in Cambodia, Solo and Pampanga. Information was collected and sorted out to evaluate the selected areas for flood and drought vulnerability and assess socioeconomic impact of flood and drought.

#### 2.3 JSCE Best Paper Award

The research paper on rainfall-runoff inundation prediction using the RRI model (produced by Takahiro Sayama, Yuya Tatebe, Susumu Fujioka, Tomoki Ushiyama, Atsuhiro Yorozuya, and Shigenobu Tanaka) was awarded the 2013 Best Paper Award by the Japan Society for Civil Engineers (JSCE). In this paper, they proposed a methodology applicable to large-scale floods worldwide and capable of analyzing rainfall, runoff and inundation simultaneously at the basin scale. The paper also reported on a case study in which they applied the proposed method to the 2011 flood in Thailand to forecast its development and plan emergency response. The award was given for their contributions to the improvement and progress of academic study and technology, i.e., proposing a new analysis methodology, performing emergency response simulation, providing information for disaster prevention, and encouraging practical applications of the method to prediction systems and risk assessment.

#### 2.4 16th Infrastructure Technology Development Award

ICHARM Researcher Atsuhiro Yorozuya, ICHARM Research Specialist Yoshiki Motonaga and Hydro Systems Development, Inc. CEO Takashi Kitsuda received the 16th Infrastructure Technology Development Award for the

development of a system for observing river and sediment discharges by the use of an acoustic Doppler current profiler (aDcp). This aDcp system had been an important project of ICHARM for several years, and was finally recognized for its outstanding capabilities of observing undersurface phenomena highly accurately even during flooding.

The award-winning system comprises a set of technologies ranging from observation to data processing and is a result of the development of peripheral devices, integration of observational results, and creation of data algorithms. It will allow general users to perform highly accurate observation of river and sediment discharges, and assist river administrators in obtaining high-quality data if widely used for discharge observation that MLIT has been conducting across Japan.



Photo- A.2 Presentation at the ceremony



Photo- A.3 Graduation ceremony for doctoral students

#### 3. Capacity Building

#### 3.1 Doctoral program: Disaster Management

ICHARM started a doctoral program, "Disaster Management," in 2010 in collaboration with GRIPS to produce experts who are capable of making policies on water-related disaster risk management and taking the leadership in implementing such policies. In 2014, Ms. Karina Vink graduated from the program after three years of hard work. On September 12, 2014, she was awarded with a doctoral degree in disaster management at the graduation ceremony held at GRIPS. For her thesis, she developed a quantitative method to evaluate flood risk management at national, regional and ever wider-area levels from the viewpoint of the disaster vulnerable.

As of October 2015, a total of six students (first-year: one, second-year: three, third-year: two) are enrolled in the doctoral program, studying climate change, risk assessment and other topics.

# 3.2 Master's program: Water-related Disaster Management Course of Disaster Management Policy Program

ICHARM provides a one-year M.Sc. program, "Water-related Disaster Management Course of Disaster Management Policy Program (JICA Training Program: Training for Expert on Flood-Related Disaster Mitigation)", as a joint effort with JICA and GRIPS. The program started its seventh year on October 4, 2013, and ended on September 11, 2014.

On September 11, 2014, the closing of ceremony the program was held at JICA Tsukuba office, where PWRI Chief Executive Taketo Uomoto, JICA Tsukuba Director Senichi Kimura and GRIPS's professor Shoichi Ando made a



Photo- A.4 M.Sc and Ph.D. students after the graduation at GRIPS

congratulatory speech, and Mr. Cabrita Alfonzo Raul Figuera of Venezuela spoke in return on behalf of the students. This year's Excellent Researcher Award was presented to Ms. Onjira Pauline Ingado of Kenya and Ms. Ferrer Santy Bumali of the Philippines. The Sontoku Award, which is given by ICHARM to the student that made the most contribution to the entire class during the program, was presented to Mr. Zaw Myo Khaing of Myanmar.

On September 12, the graduation ceremony was held at GRIPS, where the twelve students were awarded a Master's degree in disaster management.

Meanwhile, another set of students started the eighth year of the Master's program on October 4, 2015. This year, 13 students joined this one-year program.

#### 3.3 FY2014 JICA Training Program: Capacity Development for Flood Risk Management

ICHARM conducted the JICA training program, "Capacity Development for Flood Risk Management with IFAS," from July 8 to August 1, 2014. The training is designed to provide opportunity for meteorologists, river administrators,

and disaster managers in flood-vulnerable developing countries to learn about disaster management, including

evacuation plans and flood response cases in Japan, as well as to develop an action plan for local flood management of flood-vulnerable areas in their countries. These training activities also aim to enhance individual flood-coping capacities and eventually to contribute to flood damage mitigation in their countries.

In the final year of this three-year training program starting in 2012, twenty people participated from Bangladesh, Kenya,



Photo- A.5 IFAS training at ICHARM

Nigeria, the Philippines, Thailand, Butan and Vietnam, which was the largest participation that ICHARM had ever had since it started providing the training programs.

They mainly learned how to operate the IFAS system along with additional training, such as disaster prevention map training in Joso City and a study trip to the Shinanogawa River under the management of the Hokuriku Regional Development Bureau. Through the training, they made a great improvement in operation of IFAS and also learned about Japan's longstanding experience in disaster management.

#### 3.4 IFAS local workshops and lectures

ICHARM continued providing training at local sites to disseminate the use of IFAS.

We conducted IFAS training at University Tenaga National (UNITEN) in Malaysia from June 30 to July 4, 2014. The training was held as part of the research project scheduled from 2011 to 2015 on the reduction of damage by floods and landslides in Malaysia. The project was led by Tokyo University Professor Hiroyuki Tosaka and one of the research assignments organized

by Japan Science and Technology Agency (JST) and JICA as Science and Technology Research Partnership for Sustainable Development (SATREPS).

For this training, ICHARM sent Chief Researcher Yoichi Iwami, Researcher Mamoru Miyamoto and Research Specialist Duminda Perera as instructors. Participants from the university and local disaster managers were highly motivated to learn how they could apply IFAS locally, as the Malaysian government was



Photo- A.6 IFAS training at UNITEN in Malaysia



Photo- A.7 IFAS workshop at Tokyo

planning to put a flood forecasting system in place for the Kelantan and Dungun rivers.

On July 11, 2014, we conducted a workshop on free software, IFAS and iRIC, for hydrology and water resources as

the 7th seminar by the Japan Society of Hydrology and Water Resources at a satellite office of the Muroran Institute of Technology. Chief Researcher Yoichi Iwami and Researchers Mamoru Miyamoto and Shun Kudo participated in the workshop as instructors.

On October 6-10, 2014, a four-day training session on IFAS was organized under a program on "Capacity Development for Immediate Access and Effective Utilization of Satellite Information for Disaster Management" in Jakarta, Indonesia. The training program was hosted by JICA and the ASEAN Coordinating Centre for Humanitarian Assistance on Disaster Management (AHA Centre).

Eighteen participants attended the training from nine member countries of ASEAN except Singapore, which were Brunei, Cambodia, Indonesia, Lao PDR, Malaysia, Myanmar, the Philippines, Thailand and Vietnam.

The IFAS session consisted of lectures and hands-on practice. From the lectures, the participants learned an outline of flood forecasting models, advantages to use satellite rainfall products as input to the models, and the importance of model parameter identification in comparison with in-situ hydrological observations. The participants also learned that all necessary procedures in hydrological modeling (model construction, input data processing, parameter identification, and model validation) can be easily carried out with IFAS. Through the hands-on practice, they additionally learned an objective technique for hydrological prediction using IFAS.

In 2014, a total of 153 people from 16 countries participated in IFAS local workshops and lectures.

#### 3.5 Joint training for Malaysian experts

ICHARM and the University of Tokyo teamed up for five-day joint training on February 23-27, 2015, for a group of Malaysian researchers led by Dr. Lariyah Mohd Sidek from Universiti Tenaga Nasional (UNITEN) of Malaysia. This training was held also as part of the research task described in the previous section (3.4).

Nine invited Malaysian researchers were divided into two groups; Group I to attend the workshop at ICHARM on the operation of a flood forecasting model called the Integrated Flood Analysis System (IFAS) and Group II to participate in the workshop on GETFLOWS at Prof. Tosaka's laboratory of the University of Tokyo. The ICHARM group worked on flood analysis using IFAS over the Kelantan River basin and inundation analysis by applying the RRI model to the Dungun River basin.

On February 25, the two groups joined for a study trip to the lower Tone River area. They first visited the



Photo- A.8 UNITEN researchers attending the joint workshops

Tonegawa-Karyu River Office of the Kanto Regional Development Bureau of MLIT for a lecture by Director Tetsuya Nakamura on their operation. They also had a chance to take a look at the disaster management headquarters of the river office. They also walked along the Ono River, took a ride on a Harukaze patrol boat to the opposite side of the river, where they studied the Yokotone lock. The study trip helped the UNITEN researchers to have better understanding of flood control measures in Japan.

#### 3.6 Follow-up seminar in Indonesia

ICHARM convenes an annual seminar in a country of graduates from ICHARM educational programs to provide follow-up assistance. Follow-up seminars are a great opportunity for ICHARM to see how they are using what they learned at ICHARM and also to learn actual issues they face in their local practice, which later help ICHARM to improve its training programs and enhance its research activities.

The 2014 follow-up seminar was held in Jakarta, Indonesia, on March 3-4, 2015, in collaboration with the



Photo- A.9 Participants in the follow-up seminar

Water Resources Department of the Ministry of Public Works and Housing of Indonesia, the JICA Indonesia Office and other JICA experts in integrated water-resources policy. Four out of the seven Indonesian graduates from our master's program joined the seminar along with some personnel of the Public Works and Housing Ministry participating as observers.

On the first day, ICHARM Chief Researcher Minoru Kamoto gave a greeting speech with Mr. Hideki Katayama, an adviser of JICA Indonesia, and Ir. Hartanto. Dipl. He., the secretary of the director general of Water Resources. Then, three speakers, including ICHARM Research and Training Advisor Shinji Egashira, delivered a special presentation, followed by six category-A general presentations including water-related issues in Indonesia. ICHARM Chief Researcher Yoshio Tokunaga facilitated the meeting, mixing Indonesian from time to time. On the second day, the master's program graduates made a presentation along with category-B general presentations including flood risk management in Jakarta.

#### 3.7 Internship

ICHARM offers an internship program, accepting interns from both Japan and overseas. In 2014, we had five interns, two from Kyoto University, one each from UNESCO-IHE, United Nations University and the Federal Institute of Hydrology in Germany. They stayed several weeks at ICHARM and learned about IFAS, the BTOP model, and the RRI model with help from ICHARM researchers.

#### 4. Information Networking

#### 4.1 Contribution to Typhoon Committee: 47th session of the Typhoon Committee in Thailand

The Typhoon Committee is an intergovernmental community jointly organized in 1968 by the Economic and Social Commission for Asia and the Pacific (ESCAP) and the World Meteorological Organization (WMO) to promote and coordinate the development and implementation of plans to minimize human and physical damage caused by typhoons in the Asia and Pacific region.

The 47th session was convened in Bangkok, Thailand, on February 9-13, 2015, along with the 3rd joint meeting with the Tropical Cyclone Panel (PTC) of countries in southern and western Asia. ICHARM Chief Researchers, Minoru Kamoto and Yoshio Tokunaga, participated in the meeting.

As the chair of the hydrological component of the committee, Mr. Kamoto led the review of activities by the

hydrological component and discussions on the collaboration with PTC and other additional issues.



Photo-A.10 The 3rd Joint Session of ESCAP/WMO Typhoon Committee and WMO/ESCAP Panel on Tropical Cyclone

#### 4.2 Visit by Directorate General of Water Resources Indonesia

On May 20, 2014, two guests from the Directorate General of Water Resources Indonesia, Director General of Water Resources Dr. Ir. Mohamad Hasan and Director of Directorate of Water Resources Management Dr. Arie Setiadi Moerwanto, visited ICHARM with JICA expert Mr. Kunihiro Moriyasu to discuss issues on the Memorandum of

Understanding (MoU) to be concluded between the two institutes.

At the meeting, ICHARM first explained ADB projects, the SOSEI project, and other activities in which it has been involved along with achievements from such projects, and shared the list of Indonesian training participants who studied in ICHARM educational programs. In return, Dr. Arie explained the water resource strategy of Indonesia.

In the question and answer session, the Indonesian officials asked questions on the results of drought

damage assessment and measures for natural dams.

# 4.3 Information-sharing meeting with the Bangladeshi Ministry of Disaster Management and Relief

Seven officials, including Assistant Secretary Jnanendra



Photo-A.11 Director General Dr. Hasan (right foreground) and Director Dr. Arie from the Directorate General of Water Resources Indonesia



Photo-A.12 Group photo with visitors from MoDMR

N. Biswas, from the Bangladeshi Ministry of Disaster Management and Relief (MoDMR) visited ICHARM on June 12, 2014, and discussed issues on disaster management with ICHARM researchers.

ICHARM researchers introduced their research and technological development on water-related disaster risk management for several Asian regions including Bangladesh. After that, the participants discussed various issues; for example, type of data needed to monitor and predict floods, methods to collect such data, the importance of satellite data, methods to deliver information for early warning and evacuation, and the importance of disaster education.

#### 4.4 21st Session of the IHP Intergovernmental Council

The 21st session of the Intergovernmental Council of the International Hydrological Programme (IHP) was held at the UNESCO Headquarters in Paris on June 18-20, 2014. Five delegates from Japan attended the session, including Chief Delegate Kaoru Takara of the Japanese National Commission for UNESCO and Director Kuniyoshi Takeuchi of ICHARM (now Advisor).

In this session, the council members discussed the strategic plan for the eighth phase of IHP (IHP-VIII, 2014-2021) and other proposals including the establishment of new category I and II centers.

Mentioning the progress of the project entitled "Strategic Strengthening of Flood Warning and Management Capacity of Pakistan," Director Takeuchi expressed his gratitude for the support provided by the IHP Secretariat, and vowed to produce expected outputs for the country in cooperation with the secretariat. In the discussion on the strategic plan for the eighth phase of IHP, the director also emphasized the importance of implementing plans and, to do so, strengthening collaboration among category I and II centers.

#### 4.5 Side event of the 6th Asian Ministerial Conference on Disaster Risk Reduction (SE3)

During the 6th Asian Ministerial Conference on Disaster Risk Reduction, MLIT and ICHARM organized a side event on June 23, 2014, in Bangkok, Thailand. Under the title of "Water-Related Disaster Risk Information for Risk Reduction: Flood Forecasting, Disaster Information & Risk Assessment for Preventative Investment". This side event gathered government officers, experts and other various stakeholders in water-related disaster management.

After the moderator, Prof. Shahbaz Khan of UNESCO, delivered the opening remarks, Chief Researcher Hisaya



Photo-A.13 Side event in Bangkok

Sawano of ICHARM spoke, pointing out the importance of information in disaster management and addressing the need for the development of an archiving strategy for water-related disaster risk information. He also introduced examples of local practice led by ICHARM. JICA expert Kunihiro Moriyasu also spoke, stating that risk information should be easily understood by not only decision makers but also the general public and that preventive investment is very effective to reduce disaster risk.

Panelists from Cambodia, Indonesia, Myanmar and Thailand introduced their current practices of collecting, compiling and managing data at various phases of water-related disaster risk management, and also stressed the importance of data and information to encourage preventive investment.

#### 4.6 ICFM6 in Brazil

The 6th International Conference on Flood Management (ICFM6) was held in Sao Paulo, Brazil, on September 16-18, 2014. The conference was organized with the theme of "Floods in a Changing Environment" by the Brazilian Water Resources Association and Acquacon Consultoria. More than 250 participants gathered from 31 different nations.

During the three-day conference, many participants shared their experience and efforts in flood management and actively discussed important issues and challenges in the field faced by individuals, communities, local authorities, businesses, nations and regions.

ICHARM also organized a preliminary session on the International Flood Initiative (IFI) with speakers from the Federal Institute of Hydrology in Germany, the China Institute of Water Resources and Hydropower Research, the U.S. Army Corps of Engineers, IFI-LAC in Mexico, the World Meteorological Organization, and UNISDR Brazil office, including



Photo-A.14 Panelists at the IFI preliminary session hosted by ICHARM

three ICHARM members. The session was well organized, attracting over 200 attendees, and created a new thrust for the IFI flagship project to further promote benchmarking at global, national and community levels for flood risk reduction.

#### 4.7 Visit by Iranian ambassador and RCUWM director

On September 1, 2014, a ceremony for signing the memorandum of understanding between ICHARM and the Regional Centre on Urban Water Management (RCUWM) in Tehran was held. Dr. Reza Nazar Ahari, the ambassador of the Islamic Republic of Iran, and Dr. Ali Chavoshian the director of RCUWM, visited PWRI for this purpose.

The MoU was signed in the presence of the ambassador and the PWRI chief executive in the hope that the MoU would facilitate research exchange and technical cooperation for mutual benefits of both organizations.

Along with the participation in the signing ceremony, the ambassador and the delegates paid courtesy visits to Dr.



Photo-A.15 Signing MoU between ICHARM and RCUWM

Uomoto, the chief executive of PWRI, and Mr. Iwasaki, the director general of NILIM, and took a short institutional tour to the dam hydraulics laboratory and the dynamic geotechnical centrifuge laboratory.

#### 4.8 Participation in a UNSGAB meeting

The 23rd United Nations Secretary General's Advisory Board on Water and Sanitation (UNSGAB) was held on October 29-31, 2014, in Tokyo in the presence of his Imperial Highness of Japan. UNSGAB was established in 2004 in response to the request by the UN secretary general of the time to strengthen global efforts in addressing water issues, which are considered as key challenges to alleviate global poverty and achieve sustainable development.

ICHARM Director Toshio Koike participated as a speaker for the technical discussion of the meeting and delivered a speech entitled "Data Integration and Analysis



Photo-A. 16 ICHARM Director Koike at the UNSGAB meeting

System (DIAS) Contributing to Disaster Risk Deduction and Sustainable Development". In his speech, he introduced the DIAS initiative designed as part of a country-level data processing system for data archiving in order to cope with ever-increasing Earth observation data in quantity and quality. He also pointed out the importance of improving risk assessment capabilities by integration and inter-linkage of knowledge beyond disciplines, as well as the importance of co-design and co-production of good disaster management practices through collaboration between society and science and technology.

#### 4.9 Visit by Vietnam IT experts

On October 22, 2014, five Vietnamese information technology experts visited ICHARM to discuss hydrological observation and flood management.

ICHARM researchers outlined how basin monitoring and flood forecasting and warning are practiced to reduce flood damage. They also explained what measures may be effective to solve current flood-related issues in Vietnam, based on experience accumulated from local practice cases ICHARM has

implemented throughout the world. In the discussion, the importance of public involvement starting from hydrological observation to other activities that follow was also emphasized during local implementation.

#### 4.10 Visit by a minister from Uttar Pradesh State in India

On October 28, 2014, HE Shivpal Singh



Photo-A.17 Meeting with information experts from Vietnam



Photo-A.18 Group photo with Indian officials and a water resources expert of the World Bank

Yadav, the honorable cabinet minister, Mr. Deepak Singhal, the principal secretary of the Irrigation and Water Resources Department, and three water resource experts from Uttar Pradesh State, India, visited ICHARM with Mr. Jun Matsumoto, senior water resources management specialist of Global Practice-Water at the World Bank, to collect information on innovative flood risk management.

The state is located in the Ganges River Basin and suffers flood damage frequently. In fact, a large-scale flood and inundation occurred last July in a northern part of the state, which shares the border with Nepal, and dozens of people died or went missing during the event. Flood risk management has been recognized as an urgent matter and finally addressed as a project led by World Bank.

In the meeting, the Indian experts first explained about the current situations of flood disasters and risk management in the state while ICHARM gave a presentation on flood forecasting and warning systems, flood risk assessment and other technologies in addition to an outline of ICHARM. The participants had a lively discussion, exchanging views and ideas.

#### 4.11 Second joint project team meeting of Sentinel Asia Step 3

Sentinel Asia is an initiative in which disaster management and space agencies in the Asian region collaborate to use satellite observation data through information and communication technology in order to reduce disaster damage in the region. The initiative has addressed a wide range of challenges from research and development to satellite information sharing. It is currently at the full-fledged implementation stage (Step 3), which began in 2013, aiming to achieve sharing a broader array of satellite data for wider application.



Photo-A.19 Sentinel Asia Step 3 meeting in Yangon, Myanmar

The second joint project team meeting of Sentinel Asia Step 3 was held on November 19-21, 2014, in Yangon, Myanmar. Forty-five people from 29 organizations attended the meeting to report and discuss issues on various topics. ICHARM Chief Researcher Yoichi Iwami participated in the meeting and chaired the working group on flood. He also reported on the current activities and future direction of the flood working group in the meeting, as well as relevant activities of ICHARM.

#### 4.12 Workshop in Myanmar

ICHARM Director Toshio Koike and Chief Researcher Hisaya Sawano participated in a workshop, "River Basin Management using Science and Technology", held on November 24, 2014, in Nay Pyi Taw, Myanmar. The workshop was co-hosted by the JICA-JST SATREPS Myanmar Project (led by Tokyo University and Yangon Technical University), the Network of Asian River Basin Organization, and the Ministry of



Photo-A. 20 Participants of the workshop in Myanmar

Transportation, Myanmar.

The ICHARM director made a keynote speech, in which he emphasized the importance of the role of science and technology and data archiving that support them in order to operate optimal water resources management for sustainable development and security of mankind. He also explained that various organizations of Japan have come together as Team Japan to make orchestrated support for the efforts of Myanmar institutions to improve the management of water-related disaster risk. Chief Researcher Sawano delivered a presentation on a method for water-related disaster risk assessment and its use in addition to outlining ICHARM's activities and an ADB project currently in progress in Myanmar.

They also joined a panel discussion and discussed the necessity of practicing data archiving and the importance of producing leaders for sustainable capacity development.

#### 4.13 Visit by the Federation of Thai Industries (FTI) member companies

On December 17, 2014, 13 representatives from 11 member companies of the Federation of Thai Industries (FTI) visited ICHARM to exchange views and ideas on issues related to water management. The participating companies belong to various industry sectors in Thailand including water supply, energy, petrochemistry, and pulp and paper. Through the meeting, they showed great interest in Japan's approaches to water resources management and disaster management.



Photo-A.21 Meeting with FTI member companies

The meeting started with a presentation by ICHARM Chief

Researcher Masahiko Murase, who outlined the organization and activities of ICHARM. Chief Researcher Hisaya Sawano followed and explained about projects that ICHARM had been carrying out in Thailand. After asking questions on the presentations, the FTI members shared their experiences with floods and droughts in the past.

This meeting revealed that few companies in the group suffered direct damage from the 2011 flood. Instead, many of them suffered from drought events in the past. They presented cases of concerted area-wide effort to ensure effective

water use in eastern Thailand, where many of the companies are located and serious droughts were once common. Finally, ICHARM and the visiting group agreed to continue sharing useful information with each other.

#### 4.14 Visit by Iranian parliamentary delegates

On December 19, 2014, parliamentary delegates from the Islamic Republic of Iran visited PWRI with members of the Iranian embassy for the courtesy visit to the PWRI Chief Executive and discussion with ICHARM researchers.

The delegation led by Mr. Iraj ABDI, including members of the




Photo-A.22 Courtesy visit to the PWRI chief executive by Iranian parliament delegates

parliament's Social Commission and the embassy, visited PWRI Chief Executive Taketo Uomoto and received a brief explanation on civil engineering research in Japan. They also visited ICHARM and discussed activities for water-related disaster risk reduction and exchanged views on issues related to the depletion of Lake Urmia and related technologies in Japan.

#### 4.15 Visit by delegates from Asian countries

On February 2, 2015, five representatives from China, Korea, Thailand, Turkey and Vietnam visited ICHARM as part of the fellowship program organized by the Japanese National Commission for UNESCO of MEXT. ICHARM has been supportive of this fellowship program.

They took a short tour of PWRI facilities and visited the hydraulic laboratory to learn about research directly related to a public infrastructure project. After that, they paid a courtesy visit



Photo-A. 23 ICHARM director and visitors from Asian countries

to ICHARM Director Toshio Koike and discussed activities of UNESCO centres.

#### 4.16 Visit to the Ministry of Public Works and Housing, Indonesia

ICHARM sent Chief Researcher Hisaya Sawano and Senior Researchers Daisuke Kuribayashi and Morimasa Tsuda to Indonesia on February 9-10, 2015, to visit its Ministry of Public Works and Housing, where they planned to meet with officials and experts and discuss issues including the possibility of data collection.

On the first day, the ICHARM researchers paid a courtesy visit to Mr. Basuki Hadimuljono, the minister of Public Works and Housing, with four JICA Experts, Messrs. Moriyasu, Watanabe, Miura and Nakao, and JICA Advisor Mr. Katayama to exchange views and opinions. The minister showed great interest in activities of ICHARM and requested for its participation in Indonesia's Water Week,



Photo-A. 24 Chief Researcher Sawano with Minister Basuki

scheduled next May. They also met with Dr. Mudjiadi, the director general of Water Resources, Dr. Arie, the director of Directorate of Water Resources Management, and Dr. Made, the head of Subdit of Hydrology & Water Quality, and

explained to them about the Solo River project of the SOUSEI program and ICHARM's training and educational programs in which several Indonesian students have studied, as well as requested for arrangement for data collection.

#### 4.17 PAGASA-UNESCO seminar in the Philippines

On February 24-26, 2015, the International Seminar on Enhancing Resilience against Multi-Hazards through Effective Mitigation Systems and Adaptation Strategies was jointly convened by UNESCO and the Philippine Atmospheric, Geophysical and Astronomical Services Administration (PAGASA). Chief



Photo-A. 25 Chief Researcher Murase at the seminar

Researchers Masahiko Murase and Yoichi Iwami and Senior Researcher Morimasa Tsuda attended the meeting from ICHARM.

The seminar was held to discuss how to improve the coping capacity for multiple disasters in light of lessons learned from Typhoon Haiyan, which hit the Philippines in 2013 and caused an unprecedented catastrophe due to huge storm surges and other hazards, affecting about 11 million people and claiming the lives of over 6,000.

Three ICHARM researchers delivered a presentation at the meeting. Chief Researcher Murase first expressed his heartiest congratulations on organizing the seminar on behalf of the International Flood Initiative (IFI), a global effort in integrated flood control, which ICHARM serves as its secretariat. He then spoke about the current activities of IFI. Chief Researcher Iwami presented the characteristics of damage caused by floods, storm surges and tsunamis that Japan has ever experienced as well as lessons and efforts to reduce disaster damage in consideration of those characteristics. Senior Researcher Tsuda updated the participants with the latest information on flood forecasting and warning technologies, such as IFAS, the RRI model, the BTOP model, and Indus-IFAS, which was a system specifically designed for the UNESCO Pakistan project.

In addition, Ms. Santy B. Ferrer (NIA-UPRIIS, Dam and Reservoir Division) and Mr. Emar Guevara Basilan (Mines and Geosciences Bureau), who graduated from the master's program organized by ICHARM and GRIPS, also reported on their research at ICHARM.

#### 4.18 Visit by UNESCO officials

On March 10, 2015, Dr. Alexandros K. Makarigakis and two other experts from the UNESCO headquarters visited ICHARM. They were showed around ICHARM experiment facilities and received a brief explanation about quality management on hydrological observation at ICHARM's current meter calibration facility. After that, they paid a courtesy visit to ICHARM Director Toshio Koike and discussed the roles of science and technology for disaster risk reduction, as well as activities of UNESCO centres.




Photo-A.26 Visitors from UNESCO headquarters at the current meter calibration facility

## 4.19 Third UN World Conference on Disaster Risk Reduction

UNWCDRR is an international conference hosted by the United Nations to develop global disaster risk reduction strategies. The first conference was held in 1994 in Yokohama, Japan. The second one was held in 2005 in Kobe, Japan, which adopted a global disaster risk reduction policy, known as the Hyogo Framework for Action. The Sendai conference is the third gathering joined by 187 of 193 UN Member States with a total participants of over 140,000. According to the United Nations Office for Disaster Risk Reduction (UNISDR), some 6,500 nations' leaders, ministers, representatives of international organizations and internationally accredited NGOs attended the intergovernmental and multi-stakeholder segments, and many more participated in related events such as public forums.

"Working Session: Risk Identification and Assessment" was about risk information, which is essential in risk identification and assessment. They discussed how the information can be used in policymaking effectively.

ICHARM Chief Researcher Hisaya Sawano was one of the panelists in this session. He pointed out the need of risk assessment, which encourages prior investment to assess the effectiveness of planned structural measures (i.e., simulation on changes in damage with or without measures), and stressed the importance of data collection and



Photo-A. 27 Panelists at UNWCDRR

management, which is critical in accurate risk assessment. He also spoke about contributions of ICHARM in international cooperation.

#### 5. Local Practices

#### 5.1 UNESCO Pakistan project

ICHARM completed the UNESCO Pakistan project, "Strategic Strengthening of Flood Warning and Management Capacity of Pakistan," in June 2014. The project started in the fiscal year of 2011 after the huge flood disaster in 2010, which caused serious damage over the country. ICHARM assisted this project in the development of a flood forecasting and warning system, the detection of inundation area, and capacity development.

The flood forecasting and warning system is called Indus-IFAS, which is devised by coupling two runoff analysis models (IFAS, RRI) that have been developed and continuously improved by ICHARM. Indus-IFAS is designed to cover a large area of the Indus River with a vast river basin alongside. Besides flood forecasting and warning, the system is also capable of simulating inundation area. It was initially put on trial run at the Pakistan Meteorological Department in June 2013 and then officially in operation in June 2014 for flood forecasting (PMD and warning. Web site: http://www.pmd.gov.pk/FFD/index files/ifashyd.htm)



Photo-A. 28 Participants in the workshop




Photo-A. 29 Sample display image of Indus-IFAS

In this project, capacity development training was

also provided for Pakistani engineers. A total of five trainees were sent by the Pakistani government to study in the master course jointly managed by ICHARM and GRIPS. A ten-day workshop was also organized for middle to high ranking administrative officers in 2012 and 2013, in which 11 trainees learned flood management strategy practiced in Japan.

On June 25-26, 2014, a workshop on the use of remote sensing data for flood warning and management was held in Nay Pyi Taw, Myanmar. ICHARM researchers presented the results of the project.

During the project period, ICHARM conducted international workshops and on-site IFAS operation training 10 times in total.

#### 5.2 ADB Myanmar project (TA8456)

An ADB-funded capacity development technical assistance project for Myanmar, "Transformation of Urban Management (TA8456)," was launched. The objective of the project was to promote sustainable urban development in Myanmar cities through the improvement of the management capacity of national and local governments. It comprised two parts: Part I for enhancing the capacity of urban public services such as water supply, waste management, and drainage and Part II for improving the capacity of



Photo-A. 30 Inception meeting in Nay Phy Taw

flood management. ICHARM was assigned to the second component of the project to provide technical assistance in collaboration with Japanese companies. Part II was carried out specifically for the three Myanmar cities of Yangon, Mandalay and Mawlamyine.

Part II supported the Department of Meteorology and Hydrology (DMH), the Ministry of Transport, which is responsible for flood forecasting and warning. The project assisted DMH in flood and storm-surge assessment for the project area, and in the institutional capacity-building through training on the use of the Rainfall-Runoff-Inundation model and a storm-surge model. In addition, training activities were planned to improve the capacity of flood risk assessment for the central and local governments in charge of flood management.

The inception meeting of Part II was convened in Nay Pyi Taw on September 16, 2014. A group of six ICHARM researchers led by Chief Researcher Hisaya Sawano participated in the meeting along with officials from Myanmar's central and local agencies involved in flood management. ICHARM staff outlined the project and discussed the current conditions of flood risk reduction efforts, challenges and opportunities regarding the three cities with the participants.

ICHARM researchers also visited the country on October 8-18 for on-site investigation in the project areas. They also collected necessary data and information and had meetings with officials from government agencies, JICA, UN agencies and those involved in Part I of the project. With more training and other activities already scheduled, the project is expected to help Myanmar improve its flood management capacity to a greater degree.

# 5.3 Introduction of Auto IFAS in the Philippines (ADB TA8074-REG)

As a support activity for the joint technical assistance project (TA8074-REG) organized by ADB and JAXA, the Auto Integrated Flood Analysis System (Auto IFAS), developed by ICHARM, was test-installed at



Photo-A. 31 Lecture on Auto IFAS for PAGASA engineers

the headquarters of the Philippine Atmospheric Geophysical & Astronomical Services Administration (PAGASA).

ICHARM Researcher Mamoru Miyamoto had been involved in the introduction of Auto IFAS until June 4-6, 2014, including giving a series of lectures on the outline and operation of the system for engineers in PAGASA. Auto IFAS is specifically designed as a real time flood forecasting system for the Cagayan River basin, where flood damage is frequent. The most important characteristic of this system is to use GSMaP, satellite rainfall data provided by JAXA, after calibrating it to ground rainfall. The forecasting results are made available at the PAGASA website on a real-time basis to assist local governments to issue evacuation orders quickly at a proper timing. The system was given a test run and calibration during the flood season in 2014, and is currently available for at the PAGASA website for policy makers.

#### 6. Outreach

#### 6.1 International symposium by ICHARM and GRIPS

On September 30, 2014, ICHARM and GRIPS co-hosted an international symposium, "Together with the People Coping with Increasing Water-related Disasters in the World," in Tokyo.

This symposium was intended to report past and current activities of ICHARM and to discuss what ICHARM should do and how it should achieve them in the coming age of post-2015 sustainable development goals and post-Hyogo Framework for Action with researchers and experts from Japan and overseas.

The symposium opened with greetings by PWRI Chief Executive Taketo Uomoto and GRIPS President Takashi Shiraishi, followed by congratulatory remarks from Dr. Koji Ikeuchi, the director-general of the Water and Disaster Management Bureau, MLIT, and Mr. Masashi Akiba executive secretary of the Japan National Commission for UNESCO, MEXT. ICHARM Director (now Advisor)

Kuniyoshi Takeuchi made a keynote speech entitled "Goals, Strategies and Achievements of ICHARM," outlining the eight-year effort of ICHARM including research, training, information networking and local practices. Prof. Toshio Koike of Tokyo University delivered a presentation, "Science and Technology Supporting Water-related Disaster Risk Reduction," explaining the importance of creation of new knowledge by using information ever increasing in quality and quantity, as well as introducing the project of the Global Earth Observation System of Systems (GEOSS).



Photo-A. 32 Keynote by Professor Takeuchi



Photo-A. 33 Professor Koike (left)



Photo-A. 34 Panelists at the symposium

Three speakers were invited to share the experiences and efforts related to a mega disaster. Dr. Kate White, a senior lead of the US Army Corps of Engineers, first reported on Hurricane Sandy in 2012 in the U.S., Prof. Jonna Estudillo of GRIPS spoke about Typhoon Haiyan in 2013 in the Philippines, and finally Prof. Dr. Shahbaz Khan, the deputy director of UNESCO Jakarta, presented on the Indus flood in 2010.

A panel discussion, "Towards Water-related Disaster Risk Reduction, ICHARM's Challenge," was also held with Prof. Koike as a moderator, joined by the three invited contributors and four additional panelists: Prof. Tadashi Yamada of Chuo University, Prof. Kaoru Takara of Kyoto University, Prof. Taikan Oki of Tokyo University, and Mr. Yusuke Amano, the director of the International Affairs Office, River Planning Division, MLIT. The panelists presented the latest studies and international strategies on water disaster damage reduction, and had productive discussions with the audience on various issues, such as difficulties in assisting localities in project implementation and the importance of individuals and institutes in facilitating the concept of "working together" in multi-disciplinary areas.

The symposium was attended by nearly 200 participants and successfully ended with the closing remark by PWRI Executive Hiroshi Fujisawa.

A report on this symposium has been available at the ICHARM homepage as the Technical Note of PWRI No.4296 "Report on ICHARM International Symposium."

#### 6.2 ICHARM Open Day 2014

ICHARM held the annual "ICHARM Open Day" on April 18, 2014, as a part of the open house event of PWRI during the Tsukuba Science & Technology Week in April. Foreign researchers and master and doctoral students of ICHARM prepared for this event. A total of 66 students, exceeding the number of the previous year, visited ICHARM from the Ibaraki Prefectural Takezono High School and the Ibaraki Prefectural Namiki Secondary School.



Photo-A. 35 Students and ICHARM staff at the entrance hall

ICHARM Director Kuniyoshi Takeuch welcomed the students in the ICHARM auditorium, and Research Specialist Kelly Kibler from U.S. delivered a lecture on disaster damage in Colorado in 2013. Doctoral student Robin Kumar from Bangladesh also delivered a lecture on Bangladesh including history and geography, water-related and other natural disasters.

After the lectures, the students moved to the second floor of ICHARM to attend the poster session prepared by ICHARM students from 11 countries including the Netherlands, Guatemala, China, El Salvador, Kenya, Myanmar, Sri Lanka, Pakistan, the Philippines, Venezuela, and Bangladesh. During the question and answer session, local school students enjoyed communicating in English, asking many questions to the researchers and students of ICHARM.

Many local students commented on this event that it was a great opportunity to be exposed to different English from various countries. The ICHARM Open Day was an exciting and productive event for both participants and ICHARM members.

#### 6.3 JAXA Talk Event

JAXA hosted a talk event, "Sora (outer space) Session," on October 25, 2014, in Tsukuba, Japan.

The event was held under the grand theme of "Capturing Changes of Earth from Space" with small presentations and discussions. ICHARM Senior Researcher Morimasa Tsuda participated as a panelist and spoke about the use of satellites in disaster management.

The event attracted about 140 visitors and was viewed by over 600 people through live Internet broadcasting. The footage of the event is available on the JAXA website (http://fanfun.jaxa.jp/jaxatv/detail/3303.html).



Photo-A. 36 Panel discussion at the JAXA talk event

The senior researcher presented a brief introduction on IFAS, a flood forecasting and warning system using satellite rainfall data, which has been developed and continuously improved by ICHARM. The presentation was well received by audience and other panelists, who pointed out the importance of using satellite data provided by JAXA for public purposes and communicating information among relevant people and organizations.

#### 6.4 Online publicity and newsletters

We have constantly updated our website with news and other information to publicize our activities worldwide.

We have also published ICHARM Newsletters as a medium to periodically deliver a variety of information on research, training, local practices, and publications. The newsletters have been published on a quarterly basis since March 2006. In 2014, Newsletters No. 32 to 35 were published in March, July, October and January, for example.

#### 6.5 ICHARM R&D Seminars

We holds ICHARM R&D Seminars on an irregular basis as an opportunity for researchers inside and outside ICHARM to keep up with the latest knowledge and information from domestic and international experts in the field of hydrology and water-related disasters.



Photo-A. 37 ICHARM Newsletter

In 2014, four seminars were held as follows, inviting experts from home and overseas including Dr. Ursula Schaefer-Preuss, the chair of the Global Water Partnership (GWP).

No.	Date	Speaker	Position, Affiliation, etc.	Presentation Title
48	June 10	1. Dr. Ursula Schaefer-Preuss 2. Dr.Ania Grobicki 3. Dr.Mohamed Ait-Kad	Chair, Global Water Partnership (GWP)     GWP Executive Secretary     Chair, GWP Technical Committee	GWP strategy     GWP: Building water security, climate resilience and integrated management of water-related disasters     THE GLOBAL WATER PARTNERSHIP: A KNOWLEDGE NETWORK

49	Aug. 27	1. Dr. Takahiro Sayama 2. Dr. Yoshiki Motonaga	Senior Researcher     Research Specialist	1.Representation of Groundwater in Rainfall-Runoff-Inundation Model 2.Method of simultaneous measurement for water discharge and sediment transport using Acoustic Doppler Current Profiler ~Technology to understand the phenomenon under water-surface during flood~
50	Sep. 1	Dr. Ali Chavoshian	Director of Regional Center on Urban Water Management (RCUWM) under the auspices of UNESCO	Water resources issues in Iran and RCUWM-Tehran
51	Oct. 1	1. Dr. Kate White 2. Dr. Shahbaz Khan	Senior Lead for Global and Climate Change, Institute of Water Resources, US Army Corps of Engineers     Deputy Director and Senior Program Specialist, UNESCO Jakarta	Sharing Lessons Learned About Future Water Resources Infrastructure Challenges     Water Innovations and Cooperation -For Shaping the Future We Want for All-

#### Feature Column: 3rd UN World Conference on Disaster Risk Reduction

The 3rd United Nations World Conference on Disaster Risk Reduction (UNWCDRR) was convened on March 14-18, 2015, in Sendai, Japan.

The UNWCDRR is an international conference hosted by the United Nations to develop global disaster risk reduction strategies. The first conference was held in 1994 in Yokohama, Japan. The second one was held in 2005 in Kobe, Japan, which adopted a global disaster risk reduction policy, known as the Hyogo Framework for Action.

ICHARM made active contribution to the conference, participating in various sessions and sharing information and ideas with international audience.

Table-1 Contributions to the world conference by ICHARM

Date & Time	Session	ICHARM representative	Host	Venue		
Intergovernmental and multi-stakeholder segments						
Sat., March 14 15:00-16:30	Working session: Risk Identification and Assessment	Panelist: Hisaya Sawano (Chief Researcher)	UNISDR, WMO,UNESCO, MLIT, ICHARM, etc.	Hagi Conference Hall, Sendai International Center		
Public forum	s					
Sat., March 14 13:45-15:45	Flood in Europe: new risks and strategies to build resilience	Moderator: Kuniyoshi Takeuchi (Advisor)	German Committee for Disaster Reduction	Kawauchi Kita Campus, Tohoku University		
Sat., March 14 13:00-20:00	Disaster Management Policies – Preparedness against Large Tsunamis and Earthquake		National Graduate Institute for Policy Studies (GRIPS), UNESCO	,		
Sun., March 15 13:00-16:00	Asian Conference on Disaster Reduction 2015	Presentation speaker: Yoshio Tokunaga (Chief Researcher)	Cabinet Office, Asian Disaster Reduction Center, UNISDR, etc.			
Mon., March 16 18:00-20:00	Building an international alliance for integrated and resilient delta management		MLIT, etc.	Kawauchi Kita Campus, Tohoku University		
Tue., March 17 10:00-12:00	DISASTER RISK REDUCTION (DRR) AND INTERNATIONAL COOPERATION		JICA	Kawauchi Kita Campus, Tohoku University		
March 14-18	Panel exhibition on dis&ster management by MLIT	Daisuke Kuribayashi (Senior Researcher) Karina Vink (Research Specialist)	MLIT	AER Garden City Sendai		

For example, in "Working Session: Risk Identification and Assessment," held on March 14, ICHARM Chief Researcher Hisaya Sawano was one of the panelists in this session, representing Japan, which was selected as one of the five nations that practices risk assessment effectively.



Photo-1 Panelists at a working session

He explained that risk assessment plays an important part in evaluating the effect of structural measures as an investment prior to

disasters, and also stressed the importance of data collection and management, which is critical for accurate risk assessment. He also spoke about contributions of ICHARM in international cooperation.

Public Forum: Asian Conference on Disaster Reduction 2015

ICHARM Chief Researcher Yoshio Tokunaga participated in the forum as a speaker to present the case of a debris flow disaster in Indonesia. He outlined a landslide event that occurred on July 13, 2012, in Negeri Lima Village of

Ambon and a subsequent event of debris flow caused by the collapse of the natural dam created by the landslide. The dam collapsed on July 25, 2013, about a year after the landslide. He also spoke about the efforts in disaster damage mitigation and Japan's contribution in the efforts. Village Mayor Pesihatu was with him and explained that the debris flow was an extremely large disaster, and that only three were victimized though villagers were doing things just as

usual until a few hours before the event, adding that he was grateful to Japan for its cooperation in the emergency.

During the conference, MLIT opened an exhibition about past disasters and current efforts in disaster management. ICHARM joined this exhibition to inform the public of its contribution to the international community (Photo 2).



Photo-2 Panel exhibition

The Sendai conference was the third gathering and joined by 187 of

193 UN Member States with over 140,000 participants in total. According to the United Nations Office for Disaster Risk Reduction (UNISDR), some 6,500 nations' leaders, ministers, representatives of international organizations, and internationally accredited NGOs attended the intergovernmental and multi-stakeholder segments, and many more participated in related events such as public forums.

The 3rd UNWCDRR adopted the Sendai Framework for Disaster Risk Reduction 2015-2030 as the new global policy for disaster management. Member countries are expected to work towards disaster risk reduction in compliance with this framework. ICHARM is strongly committed to further reduction of water-related damage in the world through a diversity of activities and partnership with relevant organizations.

#### B. ICHARM Activity in FY 2015

#### 1. Special Topics

#### 1.1 MOU with NIED

ICHARM signed a memorandum of understanding (MOU) with the Research Center for Reinforcement of Resilient Function of the National Research Institute for Earth Science and Disaster Prevention (NIED) on December 16, 2015.

The MOU was to establish a framework for research cooperation and related activities through comprehensive and sustainable collaboration, and to facilitate its implementation by technical networking of research outputs for disaster risk reduction both within and outside Japan.




Photo-B. 1 ICHARM Director Koike (left) and NIED Director Fujiwara at the MoU ceremony

#### 1.2 ICHARM Director honored the Science Award

ICHARM Director Toshio Koike, also a professor of the University of Tokyo, was honored with the Science Award by the Japan Society of Hydrology and Water Resources on September 10, 2015. This award is granted to those who have made significant academic contribution in the field of hydrology and water resources through their outstanding academic work.

Professor Koike was awarded for his useful academic and social work through an advancement of hydrological monitoring and modeling with satellite observation, development of a hydrological data assimilation system and improvement of the understanding of the hydrological variation over the Asian monsoon region such as



Photo-B. 2 Director Koike with the award certificate

precipitation and runoff processes, and realization of integrated river management with the Data Integration and Analysis System (DIAS). He is currently promoting advancement in knowledge in the field of earth science and creation of social advantages as a leader of the DIAS project.

#### 1.3 Dr. Miyamoto presented with the PWRI President's Award

ICHARM Researcher Mamoru Miyamoto was honored by the President of PWRI for his excellent work at the 2015 President's Award presenting ceremony, held in July 16, 2015.

He has been involved in the development of flood forecasting systems for flood damage mitigation and also active in promoting them internationally. He was particularly recognized for the uniqueness of his work in the research and development of new technologies to increase the applicability of the systems and the ingenuities he had devised to localize them.



Photo-B. 3 Dr. Miyamoto (left) receives the award from the PWRI president

#### 2. Research – Innovative Research –

#### 2.1 Grant-in-aid research

The year 2015 was the final year of the PWRI mid-term plan, and ICHARM conducted various research tasks as part of three research projects: 1. Development of technologies to prevent or mitigate water-related disasters intensified by climate change and other factors; 5. Research on technologies for efficient use of information on disaster management and disasters; and 10. Understanding of the basin-scale behavior of substances and water-quality management technologies. The research tasks are conducted on the following themes:

- -Impact of global warming on floods and droughts in consideration of uncertainty
- -Flood forecasting for a sudden increase in river discharge
- -Technologies for efficient use of information on disaster management and disasters
- -Disaster risk reduction considering the process from water-related disaster to reconstruction
- -Development of a base system to support the comprehensive management of floods and water resources
- -Development of satellite-assisted technologies to assess inundation area, damage and hydraulic quantities over a wide area
- -Characteristics of the basin-scale behavior of substances

ICHARM conducted research on these themes in collaboration with domestic and overseas organizations in order to upgrade the accuracy in flood risk assessment in relation to rainfall and thereby improve risk management by developing and implementing effective coping measures.

#### 2.2 MEXT-led Program for Risk Information on Climate Change

# 2.2.1 Symposium on climate change impact and adaptation in water-related disasters

A symposium on climate change impact and adaptation in the field of water-related disasters was held on May 29, 2015, in Tokyo. It was jointly organized by the Water and Disaster Management Bureau of MLIT and the SOUSEI program, or the MEXT-led Program for Risk Information on Climate Change.

Mr. Atsushi Suzuki, the deputy director of ICHARM of that time, attended the symposium as a panelist and



Photo-B. 4 Presentation by Deputy Director Suzuki

presented the latest research results on water-related disaster risk assessment in Asia and production of information for adaptation.

#### 2.2.2 Meeting with the Ministry of Public Works and Housing, Indonesia

Mr. Sawano visited the Ministry of Public Works and Housing at Jakarta to meet with Mr. Mudjiadi, the director general of Water Resources, Mr. Widiarto, the director of Directorate of Water Resources Network Development, and Mr. Charisal, the head of Subdit of River Basin Planning. Mr. Sawano gave a briefing on the research that ICHARM has been conducting regarding the impact of climate change on floods and droughts over the Solo River basin as part of the MEXT-led SOUSEI program. Aware that droughts are a real possibility in the Solo River basin over the coming



Photo-B. 5 Director General Mudjiadi (right) and Mr. Sawano (left, at center)

years and adaptation may be necessary at a basin scale, Mr. Mudjiadi expects the research to deliver useful results for their future basin management.

#### 2.3 Research and International collaboration on discharge observation

In river planning, accurate, efficient discharge observation is critically important. The Hydrological Team of ICHARM has been very active at pioneering this field both at home and overseas.

#### 2.3.1 Discharge measurement workshop in the Shinano River

An on-site discharge measurement workshop was held on April 22-25, 2015, at the Shinano River Ojiya observation station in Niigata Prefecture.

This workshop was organized by the sub-committee of the Japan Society of Civil Engineers on improvement of discharge measurement technology (chair: Professor Ichiro Fujita of Kobe University). About 100 people participated from universities, hydrology-related sections of MLIT, construction consulting firms, and measurement instrument makers.

Since the objective was to upgrade measurement technology, this workshop compared different discharge measurement instruments under the uniform conditions. On the day, the flow regime was rather rough with a flow



Photo-B. 6 Workshop participants at the observation point

velocity of over 4 m/s. This time, in addition to the conventional float measurement, several methods were tested,

including electric wave current meters, electromagnetic velocity meters and image analysis. ICHARM test-ran another method using an acoustic Doppler current profiler (aDcp) to share collected data with other participants.

This workshop was a great opportunity to learn about the latest measurement technologies, as well as existing ones. For example, movie shooting for image analysis was performed in three different ways using regular high-definition cameras, nighttime far-infrared cameras and cameras mounted on a multicoptor for aerial shooting.

#### 2.3.2 30th ISO/TC113 meeting in Tokyo

The 30th ISO/TC113 meeting was convened on May 25-29 at the Japan Society of Civil Engineers (JSCE) in Shinjuku, Tokyo. The scope of ISO/TC113 is the standardization of hydrometry, or measurement of liquid flow in open channels. ICHARM participated in ISO/TC113 meetings previously held in other countries, representing JSCE, the responsible body in Japan to discuss various issues related to ISO/TC113. ICHARM prepared for this Tokyo meeting in collaboration with relevant members of JSCE and the Water and Disaster Management Bureau of MLIT. Chief Researcher Yoichi Iwami and Researcher (now Senior Researcher) Atsuhiro Yorozuya of ICHARM attended the SC1 meeting on velocity area methods as Japanese representatives.

In the ISO/TC113 meeting, Yorozuya was appointed as convener to upgrade ISO/TR 24578 (Hydrometry – Acoustic Doppler profiler – Method and application for measurement of flow in open channels) to an international standard. The meeting also approved that he would be the convener for ISO/NP 24577 (Hydrometry – Use of non-contact methods for measuring water surface velocity and discharge), which had been registered as new work item proposal, and would lead the preparation of a technical report on the topic.



Photo-B. 7 ISO/TC113 Hydrometry 30th Meeting in Tokyo

#### 2.3.3 Overseas river investigations

ICHARM has conducted river investigations in overseas countries to understand the characteristics of continental rivers that are different from those of domestic rivers. In September 2015, a team of researchers were sent to conduct investigations on the lower Mekong River basin in Cambodia and the Jamuna River in Bangladesh.

#### 2.4 On-site investigation in flood-ravaged Joso City, Japan

Due to historical heavy rain over the Tohoku and Kanto regions in September 2015, a severe flood attacked Joso

City in Ibaraki Prefecture, adjacent to Tsukuba City, where ICHARM is located. Because ICHARM started disaster-prevention town watching exercises in the last fiscal year as part of training for its master degree course and JICA's short-term programs with support from Joso City, we carried out an on-site flood damage investigation on September 17. Although the breached levee was being restored and the inundated houses were being cleaned, it was also clear that it would take quite a long time to return to what things had been before the flood.

Learning from lessons from this flood event, ICHARM is planning to upgrade rainfall prediction into an integrated process including discharge and flood prediction, to develop a timeline action plan for disaster response to encourage safe evacuation at the local government level, and to prepare a plan for systematic disaster response training, starting from the next fiscal year.



Photo-B. 7, 8 Collected flood waste

Destroyed area near the breached levee

#### 2.5 Technical advice on the SAFE prototype project

ICHARM Senior Researchers Morimasa Tsuda and Mohamed Rasmy Abdul Wahid participated in the kickoff meeting for the SAFE prototype project, "Deploying GSMaP for Decision Support in Transboundary Catchments in the Lower Mekong Basin," in Cambodia on September 16, 2015.

This project was organized based on the agreement between JAXA and the Mekong River Commission, aiming to assess the applicability of satellite rainfall information to flood forecasting and drought monitoring over farmland. ICHARM has joined the project to provide technical assistance.

ICHARM has been actively promoting the use of satellite rainfall correction technology coupled with IFAS with support from JAXA. ICHARM's role in this project is to assess the applicability of this technology to the lower Mekong Basin and provide technical advice to improve its applicability. It will also evaluate the validity of soil moisture estimated by the Mekong River Commission by means of LDAS-UT.

In the meeting, ICHARM researchers explained the methods for soil moisture estimation and satellite rainfall correction, which was followed by a lively discussion with local experts who showed great interests and expectations towards the use of satellite data in understanding the distribution of rainfall and soil moisture in the vast basin of the lower Mekong River. The project will be carried out for the next two years until December 2017.



Photo-B. 9 Meeting participants

#### 3. Capacity Building

#### 3.1 Doctoral degree program "Disaster Management Program"

ICHARM, in collaboration with GRIPS, launched a Ph.D. program, "Disaster Management Program," in 2010 to nurture professionals who can take the leadership in the development and implementation of strategies and policies in the field of water-related risk management. Two students enrolled in the third class of the program, Mr. Rodorigo Reynosa Fernandez and Mr. Muhammad Masood, finished three years of study and awarded a doctoral degree in disaster management at the graduation ceremony held at GRIPS on September 17, 2015. The titles of the doctoral dissertations they produced were



Photo-B. 10 Doctoral degree awarding ceremony at GRIPS

"Comparative Assessment of Hydrologic Functions at Large River Basins and Their Responses to Climate Change" by Mr. Rodorigo and "Assessment of Climate Change Impact on Hydrology of the Ganges-Brahmaputra-Meghna Basin and Implications for Future Water Resource Management" by Mr. Masood.

In November 2015, the doctoral program accepted two new students from Bangladesh and Pakistan, totaling six doctoral students consisting of two first-year students, one second-year student, and three third-year students. They are studying on various topics related to disaster management including climate change and risk assessment.

# 3.2 Master's degree program "Disaster Management Policy Program – Water-related Disaster Management"

ICHARM conducted the eighth year of the Master's degree program "Disaster Management Policy Program – Water-related Disaster Management (a JICA training program for flood disaster management)" in collaboration with JICA and GRIPS from October 3, 2014, to September 17, 2015.

The closing ceremony was held at JICA Tsukuba on September 16, 2015, where PWRI President Uomoto, JICA Tsukuba Director Haga, and Professor of GRIPS Ando made a congratulatory remark for the graduating students. Mr. Virk Muhammad Irfan of Pakistan spoke in return on behalf of the students. This time, the Excellent Researcher Award was given to Mr. Otieno George Chilli of Kenya and Mr. Syed Mohd Faiz of India. Mr. Navarathinam Kirushnarupan of Sri Lanka was honored with this year's Sontoku Award, a prize that is given by ICHARM to the student who helped the class most during the one-year program.

The graduation ceremony was held at GRIPS on September 17, 2015, with the doctoral students. Thirteen master's



Photo-B. 10 Closing ceremony at JICA Tsukuba



Photo-B. 11 Graduation ceremony for master's students at Grips

students were awarded the degree in disaster management.

The program has started its ninth year since October 2015 with a new set of 13 students.

#### 3.3 Short-term Training Programs

#### 3.3.1 FY2015 JICA Training Program: Capacity Development for Flood Risk Management

ICHARM conducted the JICA training program, "Capacity Development for Flood Risk Management with IFAS," from July 6 to 31, 2015. The training is designed to provide opportunity for meteorologists, river administrators, and disaster managers in flood-vulnerable developing countries to learn about disaster management, including evacuation plans and flood response cases in Japan, as well as to develop an action plan for local flood management of flood-vulnerable areas in their countries. These training activities also aim to enhance individual flood-coping capacities and eventually to contribute to flood damage mitigation in their countries.

The renewal version of three-year training program started this year. Twenty people participated from Bhutan, Bosnia and Herzegovina, Djibouti, Kenya, Myanmar, Nigeria, the Philippines, Sri Lanka and Thailand. They mainly learned how to operate IFAS along with additional training such as disaster prevention map training in Joso City and a study trip to the Shinanogawa River managed by the Hokuriku Regional Development Bureau of MLIT. Through the training, they made a great improvement in operation of IFAS and gained useful knowledge from Japan's disaster management.



Photo-B. 12.13 Lecture on IFAS

Disaster prevention map training in Joso city

#### 3.3.2 International summer program with Tokyo University

ICHARM and the University of Tokyo (UTokyo) jointly organized an international summer program, "Sustainable Water Management in an Era of Big Data," from July 27 to August 7, 2015. The decision to organize this program was motivated by the recognition of the rising importance of so-called big data (i.e., data of large volume and variety) and the necessity of an interdisciplinary approach for sustainable water resources management. A total of 33 undergraduate and graduate students and young professionals of different nationalities participated in this program, which was conducted all in English.

This two-week program consisted of expert lectures and technical exercises at UTokyo and ICHARM, and excursions to river management structures near Tokyo. ICHARM Director and UTokyo Professor Toshio Koike, then Chief Researcher Minoru Kamoto, Senior Researcher Mohamed Rasmy Abdul Wahid, Research Specialists Duminda Perera, Yoshihiro Shibuo and Patricia Ann Jaranilla-Sanchez, and Research Assistant Robin Kumar Biswas gave lectures or assistance in exercises. All activities were designed to promote problem-solving capacity for water-related problems with an interdisciplinary approach by exploiting various data and data integration functions of the Data Integration and Analysis System (DIAS) of Japan. The participants worked individually and in groups on actual problems focusing on developing resilience to disasters under climate change, preparedness for risk of unforeseen disasters, and how to introduce this risk into social management and planning for safe and naturally rich environment.

The footage of this program is available at: https://youtu.be/ricdfhPs3RU.



Photo-B. 14 Participants and organizers

#### 3.4 IFAS on-site workshops

IFAS on-site workshops were also conducted overseas in 2015 to further promote the use of the system. A total of 120 trainees from 31 countries participated in the workshops held in Japan and overseas. The number includes trainees of ICHARM's master course and short-term training courses. Countries such as Bosnia and Herzegovina, Egypt, Singapore and Yemen sent their trainees to the workshops for the first time.

The total number of trainees who have learned the operation of IFAS in workshops, short-term training courses, and the master's course, has reached 1155 from 53 countries since the fiscal 2007. IFAS has been spreading its use in many parts of the world beyond the Asian region.

#### 3.4.1 IFAS training in Viet Nam

ICHARM Researcher Mamoru Miyamoto was sent to Viet Nam on April 19-25 as a JICA short-term expert to help implement a JICA technical cooperation project, "Building Disaster Resilient Societies in Central Region in Vietnam (Phase 2)."

This project was designed for the Ca River in Nghệ An Province to eventually conduct flood forecasting by themselves, using satellite information. He lectured on flood forecasting technology and provided practical training on IFAS. Ten participants joined the training from several government agencies: three from the provincial

Department of Dike Management and Flood and Storm Control (DDMFSC) of the Department of Agriculture and Rural Development (DARD), two from the provincial North Central Region Hydro Meteorology Services, and three from Hatinh Province (two from DDMFSC of DARD and one from the Hydro Meteorology Services), and two from Quang Binh Province (both



Photo-B. 15 IFAS training at DARD of Nghệ An Province

from the Hydro Meteorology Services). Since some of the participants had already had experience with IFAS, the participants went on to learn more advanced operations such as calibrating parameters and coping with reproduction errors in analysis results. They are planning to introduce IFAS as their flood forecasting system under the leadership of the DDMFSC of Nghệ An Province.

#### 3.5 Internship

ICHARM has an internship program and has accepted interns from both Japan and overseas countries. In the fiscal 2015, two interns were accepted: one from the Bandung Institute of Technology of Indonesia and the other from Yonsei University of Korea, who were recommended by Korea's Meteorological Agency. Both stayed at ICHARM for several months to learn hydrological models such as IFAS, BTOP and RRI with technical advice from ICHARM researchers.

#### 4. Information Network

#### 4.1 7th World Water Forum

The World Water Forum (WWF) was originally proposed by the World Water Council, a France-based international NGO, and has been held every three years. It is one of the largest international events in which experts in water-related fields gather from all over the world and discuss and exhibit global water issues to find their solutions. The forum addresses a wide range of topics such as domestic water, agriculture, environment, integrated water resources management, night-soil treatment, wastewater treatment, energy and disaster. The 7th WWF was held on April 12-17, 2015, in Daegu and Gyeongbuk, Korea. About 41,000 participants from the government and other sectors of 168 countries met at the forum, including Japanese delegates from MLIT and other governmental agencies, universities, private corporations and NGOs.

WWF is a conference on a voluntary basis but has been drawn more global attention than other water-related

meetings in terms of its scale and the diversity of participating entities. It has contributed to initiating many global actions in recent years as governments and organizations announce their new commitments in this gathering and encourage relevant groups and organizations to make their own commitments and take concrete actions in a voluntary way. At WWF7, the ministerial declaration and the recommendations to ministers highlighted the importance of strengthening responses to disasters and climate change.



Photo-B. 16 EXCO venue

Nine members of ICHARM, including Director Toshio Koike,

participated in 15 sessions as either chair or speaker (see the table below). The following reports on four sessions among them.

#### Water Showcase World Final (T.WS)

Water Showcase was a special program of the Thematic Process of WWF7, which was a type of contest to select good projects on water issues. A project conducted in Ambon, Indonesia, to empower residents for possible collapses of natural dams was jointly submitted for the contest by JICA local staff, residents in the affected area, and NGOs.

The project was nominated as one of the nine final candidates among from 115 projects submitted from all over the world and finally given the Outstanding Award with a trophy. The trophy was presented to ICHARM because its chief researchers, Hisaya Sawano and Yoshio Tokunaga, led the




Photo-B. 17 Director Koike (left) and Chief Researcher Tokunaga with the trophy for the Outstanding Award

project and also because advice provided by PWRI played a key role in this successful project.

Table of the sessions in which ICHARM was involved

Date	Session	Participant from ICHARM	Organizer
Thematic Pro	cess		
Wed., April 15	Assessing, mitigating, and monitoring risk with use of innovative methodologies and technologies (T.1.3.2)		Agency, Ministry of
Thu., April 16	Preparedness, Response and Adaptation against Extreme Flood under Climate Change (T.1.3.3)	Presentation:	Han River Flood Control Office(HRFCO), ICHARM
Fri., April 17	Adapting to change: Monitoring risk and uncertainty for resilience and disaster preparedness (T.1.3.Con)		ICHARM
Wed., April 15	Water Showcase World Final (T.WS)	Co-proposal: Tokunaga (Chief Researcher)	WWF7 Secretariat
Political Proc	ess		
Mon., April 13	Ministerial Conference, Plenary Session	Koike (Director), Imamura (Former Chief Researcher), Tokunaga (Chief Researcher)	
Mon., April 13	Ministerial Roundtable 6, Adaptation to Climate Change and Management of Water related Disaster Risks		Costa Rica, Netherlands, Korea
Regional Pro	cess		
Tue., April 14	Climate change adaptation and mitigation in Africa, Americas, Asia-Pacific, Europe and the Mediterranean region / Building resilience to water-related disasters in the Asia-Pacific region (INR.1.3.AP)	Wrap-up: Kuniyoshi Takeuchi (Advisor)	International Centre for Integrated Mountain Development (ICIMOD)
Science & Tec	chnology Process		
Tue., April 14	World Water Challenge special session	Proposal: Iwami (Chief Researcher)	Korea Environment Corporation (KECO)
Tue., April 14	Advances in Drought Analysis Tools and Coping Strategies (S.3.2)	Presentation: Koike (Director)	International Drought Initiative (UNESCO/ RCUWM)
Wed., April 15	World Water Challenge ceremony session	Iwami (Chief Researcher), Imamura (Former Chief Researcher), Kwak (Research Specialist)	
Thu., April 16	Water and natural disasters (S.3.Con)	Imamura (Former Chief Researcher)	Korea Society of Hazard Mitigation (KOSHAM), Korea Environment Institute (KEI)
Side Event, et	tc		
Wed., April 15	The UNESCO'S International Hydrological Programme (IHP): Challenges and Opportunities		UNESCO-IHP
Wed., April 15	UNESCAP/WMO Typhoon Committee/ the 4th Meeting of TC Working Group on Hydrology	Moderator: Tokunaga (Chief Researcher)	Korea Institute of Civil Engineering and Building Technology(KICT)
12-17 April	Poster exhibition at the UNESCO booth and Japan Booth in EXPO	Kwak Youngjoo (Research Specialist), Karina Vink (Research Specialist)	UNESCO-IHP, government of Japan

#### 4.2 International Flood Initiative

The International Flood Initiative (IFI), initiated in January 2005 by UNESCO and WMO in close cooperation with UNU and ISDR, IAHS and IAHR, has promoted an integrated approach to flood management to take advantage of floods and use of flood plains while reducing the social, environmental and economic risks. Its secretariat is housed in ICHARM. The initiative's objective is to support national platforms to practice

evidence-based disaster risk reduction through mobilizing scientific and research networks at national, regional and international levels. The initiative is now preparing for a new mechanism to facilitate the integrated approach for flood management in the Asia Pacific (IFI-AP) through monitoring, assessment and capacity building.

#### 4.2.1 Collaborative Research with BfG

ICHARM Research Specialist Maksym Gusyev visited the Federal Institute of Hydrology (BfG) of Germany to demonstrate the Rhine River basin flood hazard maps produced in collaboration between ICHARM and BfG. These flood hazard maps represent an envelope of flood inundation extent for the entire Rhine River basin and provide important information for flood risk management.

#### 4.2.2 Joint IFI/IDI session at the UNESCO 70th anniversary symposium

ICHARM and the Regional Centre on Urban Water Management (RCUWM) organized a plenary session, "Preparatory Process for the International Initiative on Water and Disaster in the Asia Pacific Region," on October 21, 2015, in Medan, Indonesia. The session was organized during the international symposium entitled "Integrated Actions for Global Water and Environmental Sustainability" in conjunction with the 23rd UNESCO-IHP RSC meeting for Southeast Asia and the Pacific.

Prof. Koike was the moderator and explained the intention of the session. After that, Prof. Shahbaz Khan, co-moderator and the director of the UNESCO Jakarta Office, made an opening remark, which was followed by speeches and comments from representatives from ADB, ICHARM and RCUWM.

Based on the valuable inputs from presenters and participants, Prof. Koike summarized the session, emphasizing the practice for Integrated Flood Management (IFM) through sharing information and knowledge with data by practitioners. Financing mechanism and network mobilization of science and research will be discussed later.

The detailed session report including presentations is available at the IFI homepage: http://www.ifi-home.info/



Photo-B. 18 (from right to left) ICHARM Director Toshio Koike, Mr. Eric Quincieu (ADB), UNESCO Jakarta Office Director Shahbaz Khan, RCUWM Director Ali Chavoshian

#### 4.3 Visitors to ICHARM

In the fiscal 2015, ICHARM also welcomed many visitors from around the world and exchanged views and ideas on our activities and issues on water-related disaster management.

Date	Countries/affiliations of visitors	No. of visitors	Purpose of visit
May 12	Department of Hydro-Met Services of the Ministry of Economic Affairs, Bhutan	Six	To learn about IFAS at a JICA training session.
May 15	Thailand	Ten	To exchanges views and ideas on hydrological models.
June 1	Indonesia	Three	To exchanges views and ideas on hydraulic and hydrological models and risk management.
June 4	Director General, National Hydraulic Research Institute of Malaysia	Three	To exchanges views and ideas on research and training on water-related disasters and risk management.
June 12	Secretary-general II, Education Ministry of Malaysia	1名 One	To exchanges views and ideas on research and training on water-related disasters and risk management.
July 2	Officials, Ministry of Energy and Water and other government agencies	Fourteen	To learn about IFAS, BTOP, and disaster risk research.
July 15	Vice Minister, Ministry of Economic Affairs	Ten	To exchanges views and ideas on climate change research and future cooperation.
July 29	Malaysia	Six	SATREPS-Malaysia project
October 26	K-Water, Korea	Two	Meeting
November 11	Department of Water Resources, IWHR, China	One	Meeting
November 12	Yangon Technical University, Myanmar	Four	To learn about the ADB Myanmar project.
November 25	Yogjakarta Disaster Management Agency, Indonesia	Four	To exchange views and ideas on water-related disasters in Japan.
November 27	Ntou GIS Center Taiwan, ROC	One	Meeting
December 1	National Unit for Disaster Risk Management, etc., Colombia	Three	To learn about hydrometeorological research at ICHARM
	Total	Sixty-eight	

The following sections detail three of the visits listed above.

## 4.3.1 Visit by NAHRIM-Malaysia DG and delegates

On June 4, 2015, the director general and two other experts of the National Hydraulic Research Institute of Malaysia (NAHRIM) visited ICHARM. They were showed around experiment facilities and discussed water-related hazard and risk management with ICHARM Director for Special Research (now Deputy



Photo-B. 19 Discussion with NAHRIM Director General and delegates from Malaysia

#### 4.3.2 Visit by secretary-general II of Malaysia's Education Ministry

Dr. Zaini Ujang, a secretary-general II of Malaysia's Education Ministry, visited ICHARM on June 12, 2015, accompanied by Professor Kuniaki Miyamoto, Associate Professor Masaki Utsumi Assistant and Professor Naoko Kaida of the University of Tsukuba. The main purpose of his visit was to

learn about educational curriculums and facilities for the National Disaster Research Center, a new institute that Malaysia is currently



Photo-B. 20 Discussion with Malaysia's Education Ministry officer and visitors from Tsukuba University

planning to build in a new academic district called Pagoh.

Dr. Ujang and the professors met with Advisor Kuniyoshi Takeuchi and Research and Training Advisor Shinji Egashira of ICHARM, sharing information and exchanging views.

#### 4.3.3 Visit by Taiwan Vice Minister

On July 15, 2015, Mr. Wei-Fuu Yang, the vice minister of the Ministry of Economic Affairs, and nine Taiwanese delegates visited PWRI. The purpose of this visit was to follow up the joint session for adapting to change during the 7th World Water Forum in Korea, April 2015.

After a courtesy visit to Mr. Koichi Noguchi, a deputy president of PWRI, the minister and the delegates discussed technical issues related to climate change adaptation with ICHARM Director Toshio Koike and other researchers.



Photo-B. 21 Technical discussion at ICHARM with Taiwan Vice Minister

#### 4.4 Participation in international conferences

ICHARM continued participating in many international conferences hosted by UN agencies and other organizations to report its activities and discuss global water issues and to promote its global presence.

#### 4.4.1 Contribution to Expert Meeting on Developing Indicators for Disaster Risk Reduction by UNISDR

The United Nations Office for Disaster Risk Reduction (UNISDR) convened the Expert Meeting on Developing Indicators for Disaster Risk Reduction on July 27-29, 2015, at the UN Geneva Office. ICHARM Chief Researcher Hisaya Sawano attended the meeting.

It was organized to discuss what indicators should be developed to monitor the progress in the implementation of the seven targets and the four priority actions stated in the Sendai Framework for Disaster Risk Reduction 2015-2030, which was



Photo-B. 22 Open-ended Intergovernmental Expert Working
Group (OIEWG)

adopted at the 3rd UN World Conference on Disaster Risk Reduction. This time, the participants discussed the technical challenges and practical solutions for the indicators.

On September 29-30, experts nominated by their nations met at the UN Geneva Office for the first official meeting of the Open-Ended Intergovernmental Expert Working Group (OIEWG) to develop a set of possible indicators for the Sendai Framework for Disaster Risk Reduction based on the documents compiled from the expert meeting in July. Mr. Sawano also participated in this meeting with other participants. The participants discussed issues on indicators for the seven targets, which will be followed up in the second official meeting scheduled sometime later and unofficial sessions in between.

#### 4.4.2 Workshop on Risks and Impacts on Floods from Extreme Events in ASEAN Countries

ICHARM Chief Researcher Hisaya Sawano was invited, along with representatives from ASEAN countries, to make a presentation in the session of Global and Regional Perspectives. It was held as part of the Workshop on Risks and Impacts on Floods from Extreme Events in ASEAN Countries, organized by the Ministry of Public Works and Housing of Indonesia and held in Bali, Indonesia, on August 5, 2015.

Mr. Sawano addressed the Sendai Framework for Disaster Risk Reduction, adopted at the 3rd UN World Conference on Disaster Risk Reduction, and relevant activities by Japan, as well as collaborative actions between ICHARM and other countries.



Photo-B. 23 Workshop on Risks and Impacts on Floods from Extreme Events in ASEAN Countries

# 4.4.3 Workshop on "Strengthening Water Partnerships for Climate Change and Disaster Risk Management"

A workshop entitled "Strengthening Water Partnerships for Climate Change and Disaster Risk Management" was held on August 11, 2015, at the ADB headquarters in Manila, the Philippines. It was co-hosted by ADB and MLIT.



Photo-B. 24 Mr. Sawano (far left) delivers a presentation

In this three-part workshop, the third session was held under the theme of Integrated Flood Risk Management. ICHARM Chief Researcher Hisaya Sawano spoke on flood risk management in the Asian region and ICHARM's assistance in the effort including its involvement in an ADB project in Myanmar.

A panel discussion followed. Mr. Yusuke Amano, the director of the International Affairs Office of the River Planning Division, MLIT, stressed that it is important to archive disaster-related data and use them for the cost-benefit analysis of disaster prevention measures in order to gain public understanding for their implementation. Mr. Sawano also highlighted the necessity of developing risk indicators at each country to reflect the damage characteristics of each place, and explained ICHARM's efforts in providing assistance for countries working on such indicators.

### 4.4.4 4th Conference of the Taiwan Integrated Research Programme on Climate Change Adaptation Technology

The 4th Conference of the Taiwan Integrated Research Programme on Climate Change Adaptation Technology (TaiCCAT) was held on September 24-25, 2015, at the National Central University (NCU) in Taoyuan, Taiwan. ICHARM Chief Researcher Yoichi Iwami was invited as a keynote speaker and delivered the presentation entitled "Impact of Climate Change on Water-related Disasters." Under the subtitle of "Scientific Evidence, Assessment

Framework and Decision-Making," this international conference was attended by roughly 50 researchers from universities and other institutions to make presentations and discussions on environmental monitoring and added value, vulnerability assessment and environmental resilience, climate change adaptation governance, adaptation technology and local action, and other topics.

Mr. Iwami introduced technologies on which ICHARM has been keynote speech at NCU working, such as downscaling and bias correction for MRI-AGCM, runoff inundation analysis and risk assessment, as well as Japan's basic policy for climate change adaptation and risk



Photo-B. 25 Mr. Iwami delivers the keynote speech at NCU

management. A case study of the Philippines was especially recognized as useful since Taiwan shares similar climate characteristics with the tropical country.

#### 4.4.5 Technical session at the 2nd UN Special Thematic Session on Water and Disasters

On November 18, 2015, the Second United Nations Special Thematic Session on Water and Disasters took place at the UN Headquarters in New York City, the United States. ICHARM Director Toshio Koike and two other ICHARM researchers participated in the event. ICHARM and the Science Council of Japan coordinated and moderated the Science Technology Panel among its technical sessions. This high-level session gathered an audience of more than 400, which consisted of ministers and other high level government officials, and experts and leaders involved in the issues of water and disaster risk reduction worldwide.

In the Opening Plenary, His Imperial Highness the Crown Prince of Japan gave a key note lecture entitled "Quest for Better Relations between People and Water," a part of which referred to the Integrated Flood Analysis System (IFAS),



Photo-B. 26 Introduction of Science Technology
Panel Session by ICHARM Director Koike

ICHARM's research tool. The Opening Plenary was followed by the High Level Panel Debate on Water and Disasters, which Mr. Keiichi Ishii, the minister of MLIT of Japan, attended. After that, two technical panel sessions, Major Group Panel and Science and Technology Panel, were held. Prof. Koike moderated the Science Technology Panel. The Panel, "Science and Technology to Advance DRR on Water," inviting representatives from UNESCO, WMO and various other leading institutions promoting the advancement of science and technology for disaster risk reduction on water. The Panelist group consolidated their ideas into three main directions: (1) improve data collection, sharing, integration and dissemination; (2) advance inter-disciplinary and trans-disciplinary research on flood and drought risk reduction; and (3) promote regional cooperation by mobilizing existing international initiatives for supporting local/national efforts.

## **4.4.6 ICHARM contributed the UNESCO ENHANS** project in South America

ICHARM dispatched experts for the technical and scientific mission to Lima of Peru and Montevideo of Uruguay to advise UNESCO on the implementation of the project entitled "Enhancing natural Hazards resilience iN South America (ENHANS)". At the technical workshops held in Lima on September 21-22, 2015, and in Montevideo on December 10-11, 2015, ICHARM



Photo-B. 27 ENHANS workshop in Montevideo, Uruguay

provided a presentation on flood disaster risk assessment and identified the needs and capacities of the different

aspects of natural disasters during the workshop. In Montevideo, ICHARM also informed the basic information on IFAS, or ICHARM's hydrological model to facilitate the identification for the pilot river basin in Uruguay. These contributions would be the ICHARM's next step forward in South America to strengthen the network for disaster risk reduction through science and technology.

#### 4.5 Typhoon Committee

The Typhoon Committee (TC) is an inter-governmental body organized under the joint auspices of the Economic and Social Commission for Asia and the Pacific (ESCAP) and the World Meteorological Organization (WMO) in 1968 in order to promote and coordinate the planning and implementation of measures required for minimizing the loss of life and material damage caused by typhoons in Asia and the Pacific. ICHARM has been sending a chief researcher to serve as the chair of the Working Group on Hydrology (WGH).

The 10th Integrated Workshop of the ESCAP/WMO Typhoon Committee was convened on October 26-29, 2015, in Kuala rumple, Malaysia, gathering 86 participants from 14 countries.

ICHARM Chief Researcher Yoshio Tokunaga attended the meeting as the chair for WGH and took part in managing the committee and the working group. In the WGH session, the progress of the on-going projects was reported, including large-scale flood forecasting led by China, flood management led by Korea, and social impact assessment of sediment disasters led by NILIM. Mr. Tokunaga spoke on the flood disaster in Joso City, Japan, due to heavy rainfall in the Kanto and Tohoku regions in September 2015 and recent activities of ICHARM. The WGH also discussed future project possibilities.



Photo-B. 28 Participants of Typhoon Committee 10th integrated workshop

#### 5. Local Practices

#### 5.1 UNESCO Pakistan project: Phase 2

From the fiscal 2012 to 2014, ICHARM conducted Phase 1 of the UNESCO Pakistan project, "Strategic Strengthening of Flood Warning and Management Capacity of Pakistan." Subsequently, ICHARM has started Phase 2 of the project since the fiscal 2015.

In Phase 1, ICHARM developed the Indus-IFAS, a version of IFAS specifically tailored for the application to the large part of the Indus River. Short-term workshops were provided for Pakistani engineers to learn how to use IFAS and address other related issues. Some of them were even given participation in ICHARM's master degree program to learn more about the matter.

In Phase 2, the improvement of Indus-IFAS was planned to further upgrade its functions: specifically, a new function to calculate the impact of snowmelt in the upper Indus River basin and a new interface to use satellite rainfall after correction with ground rainfall. Expansion of the area coverage of IFAS was also planned to include the eastern tributaries of the Indus River in the joint effort with governmental agencies and universities of Pakistan. Training and participation in the master's program for Pakistani engineers were also scheduled in Phase 2. In addition, a new training program for discharge observation using acoustic Doppler current profilers was prepared in order to improve observation accuracy in river discharge and river bed profile.

In the fiscal 2015, the snowmelt calculation function was developed, and possible technical improvements were studied to increase the discharge forecasting accuracy of IFAS. Moreover, the applicability of Indus-IFAS was tested by applying it to the flood that occurred from July to August 2015 in Pakistan, and the results were analyzed to solve issues for better applicability.



Photo-B. 29 Experts involved in the Pakistan project

#### 5.2 ADB Myanmar project (TA8456): Transformation of Urban Management

An on-going ADB project, "Transformation of Urban Management (TA-8456): Part II Flood Management," aims at strengthening the capacity of the Myanmar government's organizations in flood risk reduction and response for the three target cities, i.e., Yangon, Mandalay and Mawlamyine. The Myanmar counterpart of this project is the Department of Meteorology and Hydrology (DMH) of the Ministry of Transport. ICHARM has been involved in this project since July 2015 with CTI Engineering International Co., Ltd.

Parts of Myanmar suffered severe flood damage in 2015 due to Cyclone Komen and is still in the process of restoration. Its central and local governments have been showing strong interests and high expectations in strengthening its flood coping capacity that this project is designed to achieve. The following are the accomplishments made during the fiscal 2015:

(1) Assessment was made to have an accurate understanding of the current conditions and needs associated


with flood management of Myanmar's central and local governments of the three target cities, including its bureau of meteorology and hydrology, and sorted out and analyzed the results of the assessment.

- (2) The technical training was conducted four times during the period between December 2014 and June 2015 for local engineers to learn how to operate the RRI model and a storm-surge model. This training was specifically provided for personnel of the bureau of meteorology and hydrology and the bureau of irrigation to become future instructors. In the training, the trainees were provided with assistance needed to develop the simplified flood and storm-surge simulation models for the river basins where the three target cities were located. A follow-up training workshop was also conducted in October 2015.

Photo-B. 30 Training on the RRI and storm-surge models at the bureau of meteorology and hydrology at Hay Phi Daw on June 15-17, 2015

- (3) A flood model was developed for the river basins where the three target cities were located with a scale adequate to conduct simulation.
- (4) Flood assessment was conducted with the developed RRI and storm-surge models for the three target cities, and drafted flood hazard maps for each target city.
- (5) Meetings were held with Myanmar's governmental agencies to explain the usefulness of flood hazard maps and their production method. The participants also discussed issues on the draft hazard maps and possible ways of using the maps effectively.
- (6) The importance of risk assessment, as well as its method, was also introduced to the government agencies. On-site investigations were conducted in the three target cities in terms of flood risk, and views and ideas were exchanged regarding the current conditions and issues on flood damage reduction.
- (7) Partnerships were strengthened with international organizations, such as UN-Habitat and UNDP, and Japanese organizations, such as JICA and Tokyo University, which have been involved in similar projects.
- (8) Technical assistance was provided for Myanmar's bureau of meteorology and hydrology to perform

simulation using
the RRI model on
the flood event
that was caused
by Cyclone
Komen and
inflicted
tremendous



July and August in 2015.



Photo-B. 31 Interim meeting of the TA-8456 Part II project at the bureau of meteorology and hydrology at Hay Phi Daw on October 14, 2015

#### 6. Outreach

#### 6.1 ICHARM Open Day joined by local high school students

ICHARM held the annual "ICHARM Open Day" on April 17, 2015, as part of the open house event of PWRI during the Tsukuba Science & Technology Week in April. ICHARM's foreign researches and students studying in its master and doctoral degree programs worked hard to prepare oral and poster presentations for this event. This year, 64 high school students and four teachers were invited; 41 from the Ibaraki Prefectural Takezono High School and 23 from the Ibaraki Prefectural Namiki Secondary School.

The ICHARM Open Day began in the ICHARM auditorium, where ICHARM Advisor Kuniyoshi Takeuchi welcomed students from the local schools. Two speakers followed, each delivering a presentation that tapped into

students' curiosity. The first speaker was Research Specialist Liu Tong from China, outlining water-related disasters and projects on which ICHARM is currently working. Ahsan Md Nasif, a doctoral course student from Bangladesh, spoke about water-related and other natural disasters that his country faces after explaining its geography and relevant conditions.

The second part of the event took place in a casual atmosphere, providing the students with an opportunity to encounter a more diverse range of people from ten different



Photo-B. 32 Presentation by doctoral student Nasif Ahsan

countries. The students moved upstairs to an open space, where ICHARM's master and doctoral students prepared posters mainly to share disaster-related information about their countries.



#### 6.2 ICHARM R&D Seminar

ICHARM holds the ICHARM R&D Seminar on an irregular basis as an opportunity for researchers inside and outside ICHARM to learn the latest knowledge and information from domestic and international experts in the field of hydrology and water-related disasters.

During the fiscal 2015, the following seminars were held with many participants from PWRI and NILIM.

No.	Date	Speaker	Speaker's affiliation	Presentation title
52	Aug. 3, 2015	Prof. Kun Yang	Institute of Tibetan Plateau Research, Chinese Academy of Sciences	Climate changes and their impacts on water cycle in the Tibetan Plateau
53	Sep. 7, 2015	Prof. M. Levent Kavvas	Distinguished Professor, University of California, Davis	Maximum Precipitation Estimation over a River Basin by Numerical Atmospheric Modeling
54	Feb. 15, 2016	Prof. Katsumi Mushiake	Prof. Emeritus of University of Tokyo and University of Fukushima	Water Cycle Basic Act: Hopes and Challenges



Photo-B. 34 Distinguished Professor M. Levent Kavvas

#### **6.3 ICHARM Newsletters**

ICHARM has published quarterly newsletters since March 2006 to publicize its activities on a regular basis including research, training, local practice, and publication. During the fiscal 2015, the centre published newsletters No.36, 37 and 38 in April, July and October in 2015, respectively, and No.39 in January 2016. Currently, newsletters are sent to about 3,900 subscribers.



No. 36 No. 37 No. 38 No. 39

Ph.D. Prog	ran	n "E	)isa	ste	er N	/lan	ade	eme	ent'	,																							(;	as c	of Fe	bruary	, 2016)
Country	Bangladesh	Bhutan	Bosnia-Herzegovina	Brazil	Cambodia	China	Colombia			Djibouti	Fiji	Guatemala	India	Indonesia	Japan	Kenya	Laos	Malaysia	Maldives	Myanmar	Nepal	Netherland	Nigeria	Pakistan	Philippines	Republic of Albania	Serbia	Sri Lanka	Tajikistan	Thailand	Timor-Leste	Tunisia	Venezuela	Vietnam	Zimbabwe	Total	(Number of students conferred degree)
2010-2013	_		מ												1																					1	1
2011-2014									1						Ė						1	1														3	1
2012-2015	1											1																								2	2
2013-2016 2014-2017	2											1									1												1			2	-
2015-2018	1																							1												2	-
Total	4	0	0	0	0	0	0	0	1	0	0	2	0	0	1	0	0	0	0	0	2	1	0	1	0	0	0	0	0	0	0	0	1	0		13	4
M.Co. Drom	<b>"</b> ~ ~	- "\	N/a+	۰.			ı D:					. ~ ~		~+ <i>(</i>	٠.,			ь:		40"	N/a		~~	~~~	^+ F	ا ما:	о. <i>г</i> Г	2	~"~	"							
M.Sc. Prog 2007-2008	ran 2	1 V	vat	er-ı	reia	3	וט ו	sas	ster	IVI	ana	ige	me 1	nt (	ان 3	ırse	OI	וט	sas	ter	1	ına	ger	ner	1t F	0110	СУ	-10	gra	m						11	10
2008-2009	2					2			1					1							1									2						9	7
2009-2010	2					1	_		1			4		3	1					1	•			_	1			2		1						13	12
2010-2011	2					2	1				1	1		2						1	2			6	1			1				1		1	H	12 19	12 19
2012-2013	2					Ė	1				Ė			Ė				2		1	1		1		Ė	1	1	1					1			12	12
2013-2014	2					1		1								1				1				1	2			2					1			12	12
2014-2015 2015-2016	1			1		-	1				1		2			3			1	1	1			2	1			2			1				1	13 13	13
Total	17	0	0	1	0	11	3	1	2	0	2	1	3	7	4	4	0	2	1	6	9	0	1	12	•	1	1	10	0	3	1	1	2	1	1	114	97
JICA trainir	ng p	rog	grar	m "	_		Ha:	zar	d M	lap	pin	g"		1 2			2	2							۱ م					۱ م				1		16	l
2004 2005					2	2								2			2	2							3					1				2		16 16	
2006					2	2								2			2	2							2					2				2		16	
2007					2	2								3			2	3							2			1		3				2		20	
2008 Total					9	2 <b>10</b>								9			2 <b>11</b>	2 11							1 10			1		9				1 8		10 <b>78</b>	
											_	_				٠.,					_									_							
JICA trainir	ng p	roc 1	grar	m "	Loc	cai	<u>=m</u>	erg	en	су (	Jpe	erat	lion	1 PI 2	an	Witi	<u>ነ                                    </u>	100	а н	aza 1	ard	Ma	ap"	1				1	1	1						10	Ī
2010	1	2												2			1			1	1			1				1	1	1						12	
2011	1	2												2			2			1				1				1	1							11	
Total	3	5												6			4			3	1			3				3	3	2						33	
JICA trainir	ng p	rog	grar	m "	Ca	pac	ity	De	vel	opn	ner	nt fo	or F	loc	d F	Risk	M	ana	age	me	nt v	with	ı IF	AS	"												
2012(A)	3															3							2		2					3						13	
2012(B) 2013	3															3							2		3					2				7		7 16	
2014	3	3														3							3		3					3				2		20	
2015		1	2							1						2				4			2		4			2		2						20	
Total	9	4	2							1						11				4			9		12			2		10				12		76	
JICA trainir	ng p	rog	grai	m "	Ca	pac	ity	De	vel	opn	ner	nt fo	or A	١da	pta	tior	ı to	Cli	ima	te	Cha	ang	je"														
2010	1													3											1					1				1		7	
UN/ISDR T	rair	ning	g cc	ours	se '	'Co	mp	reh	en	sive	e Ts	sun	am	ni D	isa	ste	r P	rev	ent	ion	"																
2008													2						2									3								11	
UNESCO F	Pak	ista	ın F	Proi	ect	wc	rks	shoi	D																												
2012				-			.,,																	6												6	
2013 Total																								5												5	
Total																								11												11	
Country	Bangladesh	Bhutan	Bosnia-Herzegovina	Brazil	Cambodia	China	Colombia	El Salvador	Ethiopia	Djibouti	Fiji	Guatemala	India	Indonesia	Japan	Kenya	Laos	Malaysia	Maldives	Myanmar	Nepal	Netherland	Nigeria	Pakistan	Philippines	Republic of Albania	Serbia	Sri Lanka	Tajikistan	Thailand	Timor-Leste	Tunisia	Venezuela	Vietnam	Zimbabwe	Total	
Total	34	9	2	1	9	21	3	1	3	1	2	3	5	29	5	15	15	13	3	13	12	1	10	27	29	1	1	19	3	25	1	1	3	22	1	343	
	l .																																				

# ICHARM Publication List FY 2014

<del>)</del>	Category	Title	Title (tentative English name)	Author 1	Author 2	Author 3	Author 4	Author 5	Books or Conference	Publisher or Conference organizer	Vol.	Start Page	End Page
_	1 Journal	A comparative study of fuzzy logic systems approach for river discharge prediction		A.W. Jayawardena	E.D.P. Perera	Bing Zhu	J.D. Amarasekara	V. Vereivalu	Journal of Hydrology		Volume 514	85	101
		Effects of livelihood strategies on mangrove-forest resource Do the consumption behaviour of households jeopardise the forest resource base?		Md. Nasif Ahsan					Management of Environmental Quality— An International Journal	Emerlad Group Publishing	Vol. 25 (6)	969	711
		Community-based flood damage assessment approach for lower West Rapti River basin in Nepal under the impact of climate change		Duminda PERERA	Akiko HIROE	D. Shrestha	K. Fukami	D. B. Basnyat	Natural Hazards	Springer	Vol. 75 No 1	699	669
		Fundamental Analysis for Flood Risk Management in the Selected River Basins of Southeast Asia		Badri Bhakta Shrestha	Toshio Okazumi	Mamoru Miyamoto	Seishi Nabesaka	Shigenobu Tanaka, Ai Sugiura	Journal of Disaster Research	Fuji Technology Press Ltd.	9 (5)	858	869
		A Quantitative Estimate of Vulnerable People and Evaluation of Flood Evacuation Policy.		Karina Vink	Kuniyoshi Takeuchi	Kelly M. Kibler			Journal of Disaster Research		Vol.9 (No.5)	887	006
		Transboundary water law and vulnerable people: legal interpretations of the 'equitable use principle.		Karina Vink					Water International		Volume 39, Issue 5	743	754
		Quantification of the adverse effects of drought caused by water supply restrictions considering the changes in household water consumption characteristics		Morimasa Tsuda	Shuzo Nishida	Masayasu Irie			Water Science & Technology: Water Supply	. IWA	Vol.14.5	743	750
		Fuzzy logic based flood forecasting model for the Kelantan River basin,Malaysia		Duminda PERERA	Livia Lahat			-	Journal of Hydro-environment Research	Elsevier			
		Estimation of Water Surface Elevation on Inundated Area Using Satellite data		Atsuhiro Yorozuya	H. Kamimera	T. Okazumi	Y. Iwami	Y. Kwak	Journal of Hydrology and Environment Research	EnviroWater Sydney	7	8	16
		Model study of the impacts of future climate change on the hydrology of Ganges-Brahmaputra- Meghna basin		Muhammad Masood	Pat JF. Yeh	Naota Hanasaki	Kuniyoshi Takeuchi	-	Hydrology and Earth System Sciences (HESS)	Copernicus Publications	19	747	770
		Direct measurement of river-bed form resistance in rivers with sand waves		Yoshiki MOTONAGA	Atsuhiro YOROZUYA	Yoichi IWAMI	Masashige YAMASAKA		River Flow 2014–Schleiss et al. (Eds) @2014 Taylor & Francis Group, London			273	278
· VV	2. Paper	流量算出に関する既往モデルの適用性に関する研究 究		本永良樹	萬矢敦啓	岩見洋一	山坂昌成		河川技術論文集	土木学会	Vol.20	31	36
		タイ2011年洪水により影響を受けた日系企業の連鎖被害特性分析		萩原葉子	栗林大輔	岡積敏雄	中須正		河川技術論文集	土木学会	Vol.20	397	402
		2011年台風12号・15号を対象としたアンサンブル降 雨流出予測実験		牛山朋來	佐山敬洋	岩見洋一	三好建正		河川技術論文集	土木学会	Vol.20	455	460
		複数の洪水イベントにおける分布型流出モデルの 最適パラメータの推定		宮本守	松本和宏	<b>連田守正</b>	雞硰巾	- 岩岩岩	土木学会論文集81(水工学)	土木学会	Vol. 71, No. 4	1,271	1_276
		分布型流出モデルのパラメータ同定への数理最適 化手法の適用		松本和宏	宮本守	山影護	津田守正	穴井宏和	土木学会論文集81(水工学)	土木学会	Vol. 71, No. 4	7.72	1_282
		山体地下水の流動を表現する分布型降雨流出モデ ルの開発		佐山 敬洋	小杉賢一朗	岩見洋一			土木学会論文集B1(水工学)	土木学会	Vol. 71, No. 4	L331	1_336
		INFLUENCE OF LATERAL BED SLOPE ON EROSION-DEPOSITION PROCESSES IN SUSPENDED-SEDIMENT DOMINATED RIVERS		Robin K. BISWAS	Shinji EGASHIRA	Atsuhiro Yorozuya			Journal of Japan Society of Civil Engineers, Ser. B1 (Hydraulic Engineering)	JSCE	Vol. 71, No. 4,	1_871	1.876
		インドネシア・ソロ川 京域における洪水流量及び氾 濫量に着目した気候変動影響評価		工藤俊	佐山敬洋	長谷川聡	岩見洋一		土木学会論文集81(水工学)	土木学会	Vol. 71, No. 4	1_1321	1_1326

			46	24	128		629	210			13	17	21	59	13	17	21	35	13	37
			45	21	125		622	202			10	14	18	26	10	41	18	32	10	34
							Vol. I	Proceedin g Vol. 2 – DC & RFADM			26(6)	56(6)	26(6)	56(6)	26(9)	56(9)	26(9)	56(10)	56(11)	56(11)
ICFM6	ICFM6	ICFM6	JSCE				IWA	ICSBE			土木研究センター	土木研究センター	土木研究センター	土木研究センター	土木研究センター	土木研究センター	土木研究センター	土木研究センター	土木研究センター	土木研究センター
Proceeding of 6th International Conference on Flood Management (ICFM6)	Proceeding of 6th International Conference on Flood Management (ICFM6)	Proceeding of 6th International Conference on Flood Management (ICFM6)	Proceedings of the 16th International Summer Symposium	9th International Symposium on Ultrasonic Doppler Methods for Fluid Mechanics and Fluid Engineering	9th International Symposium on Ultrasonic Doppler Methods for Fluid Mechanics and Fluid Engineering	Proceedings of the International Emergency Management Society 2014 Annual Conference	Proceeding Vol. 1. 9 <sup>th</sup> IWA International Symposium on Waste Water Management Problems in Agro-Industries	Book of Abstracts 5th International conference on sustainable build environment 2014	Proceeding of the Tokyo Conference on International Study for Disaster Risk Reduction and Resilience	Proceedings of the Tokyo Conference on International Study for Disaster Risk Reduction and Resilience	土木技術資料	土木技術資料	土木技術資料	土木技術資料	土木技術資料	土木技術資料	土木技術資料	土木技術資料	土木技術資料	土木技術資料
	Y.Iwami			K. Ogiwara				H. Sawano		Kuribayashi, D. Yasuda, N. H. Sawano	郭栄珠			川崎浩司						
Hisaya Sawano	M.Tsuda	Yoichi Iwami	Kuniyoshi Takeuchi	T. Furuyama	Yoshiki Motonoga			S. Tanaka	Naoko Nagumo	Lee S.	GUSYEV MAKSYM	安田成夫		信岡尚道			清水孝一		グスエフ マカシ ム	岩見洋一
Mamoru Miyamoto	S.Nabesaka	Shinji Egashira	Naota Hanasaki .	Y. Iwami	Atsuhiro Yorozuya		K. Fukami	T. Sayama	Miho Ohara	Okazumi T.	李商恩	岡積敏雄		安田誠宏	石塚忠範	岩見洋一	岡積敏雄	岡積敏雄	シュレスサバド	佐山敬洋
Toshio Okazumi	S.Fujioka	Atsuhiro Yorozuya	Pat JF. Yeh	Y. Motonaga	Tatsuya Kai	Hisaya SAWANO	Y. Iwami	Duminda Perera	Hisaya SAWANO	Kwak Y.	岡積敏雄	岩見洋一	岩見洋一	田島芳満	岡積敏雄	萬矢敦啓	中須正	ラビンドラ オス ティ	中本	杉浦愛
Badri Bhakta Shrestha	Ai Sugiura	Escalona Martinez Rosiret	Muhammad Masood	A. Yorozuya	Masahiro Hashiba	Miho OHARA	Duminda PERERA	K. M. N. K. Ranasinghe	Badri Bhakta Shrestha	Gusyev M.	栗林大輔	上野山智也	佐山敬洋	8本 守	清水孝一	事 米珠	南雲直子	th ★	岡積敏雄	<b>神田守正</b>
Development of Flood Risk Assessment Method for Data-Poor River Basins: a Case Study in the Pampanga River Basin, Philippines	DEVELOPMENT OF A FLOOD FORECASTING SYSTEM ON UPPER INDUS CATCHMENT USING IFAS	METHOD FOR DEVELOPING HAZARD MAP DUE TO DEBRIS FLOW PREDICTION	Assessment of climate change impact on hydrology through addressing model parameter-related uncertainty, case study on Ganges-Brahmaputra-Megrna (GBM) basin	Water Discharge Measurements with ADCP in High Speed Flow with High Sediment Concentration	Field observation of the river flood flow and suspended sediment distribution using ADCP	Current Issues Regarding the Incident Command System in the Philippines	Point and non-point source nutrient loading simulation for the Takasaki River basin, Chiba – Japan	Flood Hazard Modelling and Flood Damage Assessment for the Kelani River Basin, Sri Lanka	Agricultural flood risk assessment in the Pampanga river basin of the Philippines	Simplified Flood Hazard Assessment Methodology: A step towards Global Risk Assessment.	rs 国連世界防災会議へ向けてのICHARMの活動	アジアにおける水災害リスク評価と適応策の研究	降雨流出氾濫(RRI)モデルの開発と応用	台風30号によるフィリピン国における高潮災害と予警報活動	衛星雨量データの土砂災害危険度分析への活用	MODIS時系列画像と数値標高データを用いた広域の洪水氾濫域抽出~2011年タイ国チャオプラヤ川 大洪水~	多言語で利用可能な洪水災害準備体制指標の開 発	バングラデシュにおける効果的な洪水予警報システム構築のための総合意思決定手法の開発	殴られた情報下における洪水リスクアセスメントで 生じる不確実性の評価	インダス川流域を対象とした洪水予警報システムの 構築
3. Abstract											4. Article, others									
20	21	22	23	24	25	26	27	28	29	30	31	32	33	34	35	36	37	38	39	40

41	5. PWRI technical Note	5. PWRI タイ工業団地における洪水災害に対する教訓集 technical Note ~2011年洪水の総験から~	澤野久弥	栗林大輔	萩原葉子	土木研究所資料第4291号	土木研究所	
42		ICHARM国際シンポジウム 実施報告書	村瀬 勝彦	栗林大輔		土木研究所資料第4296号	土木研究所	

# ICHARM Publication List FY 2015

End Page	336	9 1942	18 245	1 13			1001		3709	205	99 104	61 66	1.15	1.395	17 244	235	61 64	69 72		15988
Start Page	328	19 1919	238				1045		3700	21 497	6	9	1_7	II_387	237	225	9	9		15969
Vol.	Vol. 10 No. 2	1	Vol.10, No.2				17 (6)		Vol. 8, No. 7	2	第21巻	第21巻	Vol.71 No. 5	Vol. 71, No. 6	No. 27	No. 27	No.37	No.37		Vol. 7, No.
Publisher or Conference organizer	International Water Association Publishing	Copernicus Publications	Fuji Technology Press Ltd.		John Wiley & Sons Ltd	John Wiley & Sons Ltd	WA.	Taylor and Francis	3331	JSCE	土木学会	土木学会		土木学会	地域安全学会 Institute of Social Safety Science	地域安全学会 Institute of Social Safety Science	地域安全学会 Institute of Social Safety Science	地域安全学会 Institute of Social Safety Science	公益社団法人砂防学会 Japan Society of Erosion Control Engineering	Idom
Books or Conference	Water Practice & Technology Journal	Hydrology and Earth System Sciences (HESS)	Journal of Disaster Research	International Journal of River Basin Management	Journal of Flood Risk Management	Journal of Flood Risk Management	Water Policy	Environmental Hazards	IEEE Journal of Selected Topics in Applied Earth Observations and Remote Sensing	Advances in River Engineering	河川技術論文集	河川技術論文集	土木学会論文集G(環境)	土木学会論文集G(環境)	地域安全学会論文集 No.27 Journal of Social Safety Science No.27	地域安全学会論文集 No.27 Journal of Social Safety Science No.27	地域安全学会第37回研究発表会(秋季)梗 概集	地域安全学会第37回研究発表会(秋季)梗 概集	International Journal of Erosion Control Engineering (DFHM6)	Remote Sensing
Author 5											浜口憲一郎·山﨑 裕介·萬矢敦啓	配島俊一·萬矢敦 啓					田中聡	盤中田		
Author 4					Hisaya Sawamo			Jeroen Warner	澤野久弥	Naoko Nagumo	宮谷綾子	渡部康祐	岩見洋一			澤野久弥	重川希志依	河本尋子	Nobutomo OSANAI	
Author 3					Mamoru Miyamoto	Shigenobu Tanaka		Karina Vink	萬矢敦啓	Miho Ohara	島本重寿	梅田真吾	工藤俊		澤野久弥	Badri Bhakta SHRESTHA	澤野久弥	澤野久弥	Masato SEKINE	Yoichi Iwami
Author 2		Sayama T.	Hisaya Sawano	Kibler, K. M.	Toshio Okazumi	Yuya Tatebe	Karina Vink	Kuniyoshi Takeuchi	Badri Bhakta Shrestha	Hisaya Sawano	柏田仁	坂井建太	萬矢敦啓	一	栗林大輔	七車筆嵐	藤生慎	大原美保	Hiroshi TAKEBAYASH I	Bhuyan Arifuzzanman
Author 1	Duminda PERERA	Rodrigo Fernandez	Miho OHARA	Juarez Lucas, A. M.	Badri Bhakta Shrestha	Takahiro Sayama	Sangeun Lee	Md. Nasif Ahsan	Youngjoo Kwak	Badri Bhakta Shrestha	梅田真吾	山田真也	小関博司	工华田丰	萩原葉子 Yoko Hagiwara	大原美保 diho OHARA	大原美保	南雲直子	江頭進治 Shinji Egashira	Youngjoo Kwak
Title (tentative English name)															2011年タイ洪水の教訓を活かした現地日系企業の洪水対策強化	地域データの乏しいアジアの洪 水・紫龍地帯における簡優な洪 バリスク評価手法に関する研究 ーフィリビン共和国バンバンガ 三流域を対象として一	水害向け建物被害認定アブリ ケーションの開発 ~平成27年9 カ 月関東・東北豪雨の浸水地域で の試用~	平成27年9月に茨城県常総市で 発生した洪水氾濫の地理的特 徴		
Title	Point and non-point source nutrient loading simulation for the Takasaki River Basin, Chiba-Japan	Hydrological recurrence as a measure for large river basin classification and process understanding	Current Issues Regarding the Incident Command System in the Philippines	Integrated Flood Management in developing countries: balancing flood risk, sustainable livelihoods, and ecosystem services	Flood damage assessment in the Pampanga river basin of the Philippines	An emergency response– type rainfall-runoff-inundation simulation for 2011 Thailand Floods	Assessing the vulnerability of different age groups regarding flood fatalities: case study in the Philippines	Factors affecting the evacuation decisions of coastal households during Cyclone Aila in Bangladesh	Rapid Damage Assessment of Rice Crop for Large-scale Flood in the Cambodian Floodplain Using Temporal Spatial Data	RICE-CROPS FLOOD DAMAGE ASSESSMENT IN THE PAMPANGA RIVER BASIN OF THE PHILIPPINES	CCTVカメラと遠赤外線カメラを用いた画像処理型流速測定法の実用化	CCTVカメラを用いた水位観測精度の向上に向 けた検討	洪水中の河床高と粗度係数の変化が河川流量 の算定に及ぼす影響	上水道の用途別月使用水量の時間的配分によ る用途別日使用水量の推計	Enhancement of Flood Countermeasures of Japaness-Affiliated Firms based on the Lessons Learned from the 2011 Thai Flood	Study on Basic Flood Risk Assessment Method in Asian Flood Prone Area with Limited Regional Data -Case Study in Pampanga River Basin, Philippines-	Development of Application for Building Damage Inspection after Flood -Triak in Immdated Area dur to Heavy Rain in kanto and Tohoku Region in September, 2015-	Geographical Characteristics of Flood Occurd in Joso City, Ibaraki Prefecture in September, 2015.	Sediment runoff processes and possibility of sediment control structures in the 2013 event at Izu-Oshima	Prompt Proxy Mapping of Flood Damaged Rice Fields using MODIS-derived Indices
Category	1 Journal									2. Paper										
No.	1	2	ဗ	4	2	9	7	8	6	10	11	12	13	14	15	16	17	18	19	20

Proceedings of MODILLOW and More 2013	21st International Congress on Modelling and Simulation (MODSIM2015) 21st International Congress on Modelling and Simulation (MODISM2015) 21st International Congress on Modelling and Simulation (MODSIM2015)				90			Modelling and Sim Society of Austral Zealand Inc. Modelling and Sim Society of Austral Scolety of Austral Scolety of Austral Scolety of Austral Scaland Inc. Modelling and Sim Society of Austral Scaland Inc. Modelling and Sim Society of Austral Scaland Inc. Modelling and Sim Society of Austral Hazards E Zealand Inc. Lealand Inc. Lealand Inc. Latter Scolety of Austral Hazards E Science Latter Scolety of Austral Hazards E Science Latter Science Austral Colida Inc. DFHM-6 DFHM-6 DFHM-6	ode liing and aland hich. Aland hich of the ode liing and coicty of Au saland hich. Aland hich ode liing and coicty of Au saland hich. Aland hich ode liing and ode liing	note liling and cookers of Au-seland hor Local cookers of Au	otolelling and coicty of Au co	Modelling and Simulation Society of Australia and New Zealand Inc. Modelling and Simulation Society of Australia and New Zealand Inc. Modelling and Simulation Society of Australia and New Zealand Inc. Modelling and Simulation Society of Australia and New Zealand Inc. Modelling and Simulation Society of Australia and New Zealand Inc. Modelling and Simulation Society of Australia and New Zealand Inc. Modelling and Simulation Society of Australia and New Zealand Inc. Modelling and Simulation Society of Australia and New Zealand Inc. Modelling and Simulation Society of Australia and New Zealand Inc. Modelling and Simulation Society of Australia and New Zealand Inc. Modelling and Simulation Society of Australia and New Zealand Inc. Modelling and Simulation Society of Australia and New Society Of Australia and New Zealand Inc. Ax+** Ax** A** A** A** A** A** A** A** A**	delling and delling and liand Inc. Autor for	leiling and leil	iffing and fine, and for A.
Proceedings of MOL	21st International Couch and Simulation (MOI) 21st International Coand Simulation (MOI) 21st International Coand Simulation (MOI) 21st International Coand Simulation (MOI)	International Co Simulation (MOI International Co Simulation (MOI International Co Simulation (MOI International Co Simulation (MOI International Co Simulation (MOI International Co		NSIMZOON SINGLESS SIN	Nugress on P SIMZO15) ISMZ015) ISMZ015) Ingress on I SIMZ015) Ingress on I SIMZ015) ISMZ015) ISMZ015) ISMZ015) ISMZ015) ISMZ015 in #秦2015 in	Nigress on Modelli Nigress on Modelli Nigrass on M	Nigress on Modelling SIMZ015) nigress on Modelling JISMZ015) nigress on Modelling SIMZ015) The Factor of the res Linion The Factor of the r	u 0 0 Int	o 0 Ind. Ind.	6 9 Int Int	9 9 19 194	9 9 1 154 154	0 0 int int	9 9 100	0 0 104 104
竹内邦良 Kuniyoshi Takeuchi and	21s anc 21:	##   ##   ##   ##	it International Con Simulation (MODI) Is International Con Simulation (MOD: Simulation (MOD: Simulation (MOD of Simulation (MO	it International Congress i Simulation (MODISM20) is International Congress is Immulation (MODSIM20) is International Congress is Immulation (MODSIM20) is International Congress is Immulation (MODSIM20) international Congress is Simulation (MODSIM20) interactive opernaccess international Googenees Uniteractive opernaccess international Gooscopernees Uniteractive opernaccess international Gooscopernaccess international Gooscopernees Uniternational Googenees Uniternational Gooscopernees Uniternational Gooscopernees Uniternational Googenees Uniternational Gooscopernees Uniternational Gooscop	if international Congress on I Simulation (MODISM2015) it international Congress on I Simulation (MODSIM2015) internative open-raccess jouropean Geosciences Union riberactive open-raccess jouropean Geosciences Union the Observation for Water Cy, If, 20-23 October 2015, ES-III	Zist International Congress on Modelli and Simulation (MODISM2015) Zist International Congress on Modelli and Simulation (MODSIM2015) Zist International Congress on Mode	Zist International Congress on Modelling and Simulation (MODISM2015) Zist International Congress on Modelling and Simulation (MODSIM2015) Zist International Congress on Modelling and Simulation (MODSIM2015) Zist International Congress on Modelling and Simulation (MODSIM2015) An international Congress on Modelling and Simulation (MODSIM2015) Zist International Congress on Modelling and Simulation (MODSIM2015) An interactive open-access journal of the European Geosciences Union Zist Auth Observation for Water Cycle Science 2015, 20-23 October 2015, ESA—ESRIN, tally Proceeding of DFHM—6 Proceeding of DFHM—6	φ							9 9 104 104
	ome o														
	Akira Hasegawa Jun Magome		Akir Hasegawa Jun Magome Akir Hasegawa Jun Magome Akir Hasegawa Bun Magome Akir Bayashi Hasya Sawano Kurhayashi Hasya Sawano Yoichi Iwami	Akira Hasegawa Jun Magome Akira Hasegawa Jun Magome 黑林大輔 Baisuke Kurbayashi Hasaya Sawano Hisaya Sawano Kapirahi K Takeuchi K Takeuchi Shigenobu	ir h Ti ha. Hasegawa Jun Magome At大輔 漢野久弥 iribayashi Heaya Sawano iribayashi Takeuchi Takeuchi Inaha	ire Hasegawa Jun Magome HA大輔 海野公子 Hasya Sawano ribayashi Hasya Sawano lidih Iwami lidhi Iwami maka maka	Avira Hasegawa Jun Magome Avira Hasegawa Jun Magome Avira Hasegawa Jun Magome Daisuke Hasayashi Hasaya Sawano Kurbayashi Kareuchi K Takeuchi Mami Tanaka Tanaka	Akira Hasegawa Jun Magome Akira Hasegawa Jun Magome Jun Magome Akira Hasegawa Jun Magome Daisuke Kurbayashi Hasaya Sawano Kurbayashi Kareuchi Kareuchi Taraka Toichi Iwami Tanaka Toichi Iwami Tanaka Hasaya Magome Akira Hasaya Shigenobu Tanaka Hasaya Kareuchi Tanaka Hasaya Kareuchi Tanaka Hasaya Kareuchi Magome M	# Thin Magome Auth Magome 林大輔	## The Purple of Purple o	Takeuchi Takeuchi Takeuchi IwaMII Iserobu Inda IwaMIII Iserobu Inda	Akira Hasegawa Jun Magome Akira Hasegawa Jun Magome Balakh Wan Jun Magome Laishe Kurbayashi Hasaya Sawano Kurbayashi Hasaya Sawano Kurbayashi Hasaya Sawano Shigenobu Tanaka Tanaka 中村要介 Toichi IWAMI 中村要介 工磷俊	#大手 ##	#大利 Nagome April Nagome #大村 asseggawa Jun Magome #大村 asseggawa Jun Magome nicke misuke Hisaya Sawano Takeuchi idih Iwami naka nichi Iwami naka hiji Iwami Takeuchi Takeuchi Takeuchi Takeuchi Iwami Iwami Iwami	Akrit Hasegawa Jun Magome Akrit Hasegawa Jun Magome Daisuke Hasaya Sawano Balik Hasaya Sawano Balik Hasaya Sawano Kurbayashi i Hasaya Sawano Kurbayashi i Kakeuchi Kakeuchi Tanaka Tanaka Hajik
長谷川聡 Akira Hasegawa Hiroshi Koseki Duminda Perera	Akira F	馬龍維 栗林大津 Ha magome Kurbaya Ha Lill 開來 出朋來 当是某一个一个一个一个一个一个一个一个一个一个一个一个一个一个一个一个一个一个一个	馬龍村 無報報 無報本人 Jun Magome Daisuk, Curban Haraman Haraman Hasegawa A. K. Tak	minder over a Akira p.    ####   ###   ###   ####   ####   ####   ####   ####   #####   #####   #####   ######	馬衛純 票券式 Jun Magome Daistk Jun Magome Daistk 中山朋本 岩原洋 中山朋本 岩原 中山朋本 Yoichi Ushiyama Yoichi Woichi Iwami Shigen Yoichi Iwami Tanaka	mmar er er a Akira r mmagome Daisuk Jun Magome Daisuk du Jungh Ushiyama Hasegawa A. K Takk Hasegawa A. K Takk Hisaya Sawano	馬衛純 無株人 Jun Magome Purisuk Jun Magome Purisuk Jun Magome Purisuk Hasegawa A. K Takk Hasya Sawano Yoichi İwami Tanaka Sawano Shinji Purisuk Sawano EGASHIRA Yoichi EGASHIRA	馬衛維 無数の Maran Para Akira Lan Magome Daisuk Jun Magome Daisuk Curban Magome Daisuk Langurana A K Takk Hasegawa A K Takk Hasegawa A K Takk Hasegawa A K Takk Hasaya Sawano Tanaka Sawano Shinji EGASHIRA Yolchi EGASHIRA Ha	馬衛純	馬蘭鄉 Jun Magome dun Magome dun Magome dun Magome Tomoki Ushiyama A. Hasegawa A. Hasegawa A. Hasegawa A. Haseya Sawano Hisaya Sawano Kirinji EGASHIRA 遊車數傳 遊車數傳 過量光子 Yolochi Mami Yolochi Mami	馬龍鄉 Jun Magome Jun Magome Tomoki Wasona A. Hasegawa A. Hasegawa A. Hasegawa A. Hasegawa A. Toshio Koike Misaya Sawano Hisaya Sawano Misaya Mi	馬蘭鄉 Jun Magome Jun Magome Jun Magome Tomokin Washyama Tomokin Wami Isaya Sawano Hisaya Sawano Hisaya Sawano Hisaya Sawano Misaya Sawano Aida Wajiriji Majiriji Majir	馬蘭維 Jun Magome Jun Magome Hasegawa A. Hasegawa A. Hasegawa A. Hasegawa A. Hasegawa A. Hasegawa A. Hasegawa A. Hasegawa A. Hasegawa A. Hasegawa A. Yoichi Iwami A. A. A	馬蘭維 Jun Magome Jun Magome Hasegawa A. Hasegawa A. Hasegawa A. Hasegawa A. Hasaya Sawano Hisaya Sawano Magit Mami Magit Mami Magome J Magome J	馬龍龍 Jun Magome Hasegawa A. Tomoki Ushiyama Hasegawa A. Hasegawa A. Kata in Mami Magome J. Wagome J. Ushiyama T.
Maksym Gusye Atsuhiro Yorozuya Maksym Gusya		_			<del>                                     </del>	>	> 0	>	la l	>=	18   18   18   18   18   18   18   18	^ e e e e e	9 9 9	Ja   Ja   Ja   Ja   Ja   Ja   Ja   Ja	9 9 9
K. Navarathinam M. Shun Kudo A. Y. Y. Nawai J. M. Mawai J. M.	_	Maksym Gusyev A H H 長谷川聡 Akira Hasegawa			Gusyev Gusyev Gusyev	n syev	>	>	>	8   8	§   &				
transit une distributions in water sheds: Insignts for upscaling.  Agricultural flood and drought risk reduction by a proposed multi-purpose dam: A case study of the Malwathoya River Basin. Sri Lanka Construction of depth-discharge relation for inundation simulation inundation simulation in a flood and drought assessment with dam infrastructure.  A case study of the Ba River basin. Fill A case study of the Ba River basin. Fill Drought assessment in the Pamapage River brain the Discharges River bear in the Discharges.	Drought assessment in the Pampanga River basin, the Philippines – Part 1: Characterizing a	role of dams in historical droughts with standardised indices Drought assessment in the Pampanga River basin, the Philippines – Part 2. A comparative SPI approach for quantifying climate change hazards.	role of dams in historical droughts with standardised indices  Dought assead indices  Basin, the Philippines – Part Z. A comparative SPI approach for quantifying climate change hazards  River discharge simulation of a distributed hydrological model on global scale for the hazard quantification.	role of dams in historical droughts with standardized indices is tandardized indices. Drought assessment in the Pampanga River basin, the Philippines - Part 2. A comparative SP approach for quantifying climate change hazards. River discharge simulation of a distributed hydrological model on global scale for the hazard quantification. Hydrologic sensitivity of flood runoff and inundation: 2011 Thailand floods in the Chao Phraya River basin.	role of damen in historical droughts with standardized indices. Drought assessment in the Pampanga River Drought assessment in the Pampanga River basin, the Philippines - Part 2: A comparative SPI approach for quantifying climate change hazards River discharge simulation of a distributed hydrological model on global scale for the hazard quantification Hydrologic sensitivity of flood runoff and inundation; 2011 Thailand floods in the Chao Phyara River basin  出水時に河川を売下する土粒子の沈陰影像  Gaps and Opportunities of Assimilating Multi-Frequency Passive Microwave Saatellite Observations within a Mesoscale Model for Improving the Predictability of Extreme Rainfall Events in Developing Regions	role of dams in historical droughts with standardized indices is standardized indices. Drought assessement in the Pampanga River basin, the Philippines - Part 2. A comparative SPI approach for quantifying climate change hazards.  River discharge simulation of a distributed hydrological model on global scale for the hazard quantification.  Hydrologic sensitivity of flood runoff and inundation: 2011 Thailand floods in the Chao Phraya River basin.  HX##[二月11]在汽下寸名土粒子の沈陰觀察 Gaps and Opportunities of Assimilating Multi-Frequency Passive Microwave Satellite Observations within a Mosescale Model for Improving the Predictability of Extreme Rainfall Events in Developing Regions  Frequency Cassive Microwave Satellite Diservations within a Mosescale Model for Improving the Predictability of Extreme Rainfall Events in Developing Regions	role of dams in historical droughts with standardized indices is standardized indices. Drought assessment in the Pampanga River basin, the Philippines - Part 2: A comparative SPI approach for quantifying climate change hazards. River discharge simulation of a distributed hydrological model on global scale for the hazard quantification. Hydrologic sensitivity of flood runoff and inundation. 2011 Thailand floods in the Chao hydrologic sensitivity of flood runoff and inundation. 2011 Thailand floods in the Chao higher basin. Myther basin within a Mesoscale Model for Improving the Predictability of Extreme Rainfall Events in Developing Reagons. Prediction of debrie-flow and flood characteristics caused by outburst of glacial lake. Fluvial Fan Process due to Swing Phenomena	role of dams in historical droughts with standardized indices is tandardized indices is tandardized indices. Drought assessment in the Pampanga River basin, the Philippines - Part 2: A comparative SPI approach for quantifying climate change hazards. River discharge simulation of a distributed hydrological model on global scale for the hazard quantification. Hydrologic sensitivity of flood runoff and inundation; 2011 Thailand floods in the Chao Hydrologic sensitivity of flood runoff and inundation; 2011 Thailand floods in the Chao Hydrologic sensitivity of flood runoff and inundation; 2011 Thailand floods in the Chao Hydrologics sensitivity of flood runoff and inundation; 2011 Thailand floods in the Chao Hydrologic sensitivity of flood runoff and inundations with a Mesoscale Model for Events in Developing regions within a Mesoscale Model flood characteristics caused by outburst of glacial lake.  Fluvial Fan Process due to Swing Phenomena 阿賀斯川における降雨流出氾濫モデルの適用 「こういて	role of darain in historical droughts with standardized indices is tandardized indices. Drought assessment in the Pampanga River Drought assessment in the Pampanga River basin, the Philippines - Part 2: A comparative SPI approach for quantifying climate change hazards  River discharge simulation of a distributed River discharge in model on global scale for the hazard quantification in Hydrologics and order of the Chao Phydrological model on global scale for the Chao Phydrological model on global scale for the Chao Phydrological model on global scale for the Chao Phydrological model or Thailand floods in the Chao Phydrological Residual River basin  出水時に河川に水中とあまい  田水がは、2011   Hayara River basin   Mesoscale Model for Improving the Predictability of Extreme Rainfall Evertis in Developing Regions  Prediction of debris-flow and flood characteristics caused by outburst of glacial lake  Fluvial Fan Process due to Swing Phenomena [alke]  Fluvial Fan Process due to Swing Phenomena [alke]  Z011   株子水子ブラヤ川   WayKi による在5ヶ日系企   製の浸水の有無と洪水対策実施率の比較   製の浸水の有無と洪水対策実施率の比較	role of dams in historical droughts with standardized indices is tandardized indices is tandardized indices is tandardized indices in the Pompares River basin, the Philippines - Part 2: A comparative basin, the Philippines - Part 2: A comparative basin, the Philippines - Part 2: A comparative basin, discharge simulation of a distributed hydrological model on global scale for the hazard quantification invaded or global scale for the hazard quantification invaded to 70 if Thalland floods in the Chao Phaza River basin invaded to 70 if Thalland floods in the Chao Phaza River basin invaded to 70 if Thalland floods in the Chao Invade River basin invaded to 70 invade River basin invaded to 8 invade River basin invaded to 8 invade River Bairfall Events in Developing Regions Regions Prediction of debris-flow and flood characteristics caused by outburst of glacial lake Invade River Bairfall Colv C.  2011	role of dams in historical droughts with standardized indices a standardized indices bought assessment in the Pampanga River brought assessment in the Pampanga River basin, the Philippines - Part 2: A comparative Part 2 and contact change lazards and cischarge simulation of a distributed hydrological model on global scale for the hazard quantification. Involved on global scale for the hazard quantification of the part of flood runoff and invadation. 2011 Thalland floods in the Chao Phydrologics sensitivity of flood runoff and invadation. 2011 Thalland floods in the Chao Invada River basin. Hydrologic sensitivity of flood runoff and invadation. 2011 Rix 下の4-part of 2011 Rix 下の4-part of 2011 Rix 下の4-part of glacial lake. Prediction of debrie-flow and flood characteristics caused by outburst of glacial lake. Floodition of debrie-flow and flood characteristics caused by outburst of glacial lake. Floodition of debrie-flow and flood characteristics caused by outburst of glacial lake. Floodition of debrie-flow and flood characteristics caused by outburst of glacial lake. Floodition of debrie-flow and flood characteristics caused by outburst of glacial lake. Floodition of debrie-flow and flood characteristics aused by outburst of glacial lake. Floodition of debrie-flow and flood characteristics aused by outburst of glacial lake. Floodition of debrie-flow and flood characteristics aused by outburst of glacial lake. Floodition of debrie-flow and flood characteristics aused by outburst of glacial lake. Floodition of debrie-flow and flood characteristics aused by outburst of glacial lake. Floodition of debrie-flow and flood characteristics aused by outburst of glacial lake. Floodition of debrie-flow and flood characteristics aused by outburst of glacial lake. Floodition of debrie-flow and floodition of debrie-flow	role of dams in historical droughts with standardized indices a standardized indices bought assessment in the Pampanga River brought assessment in the Pampanga River basin, the Philippines - Part 2: A comparative basin, the Chaol purposed for quantification of decharge simulation of a distributed quantification with a distributed quantification with a food runoff and interded gas and Opportunities of Assimilating Multiple Frequency Passive Microwave Satelite Observations within a Mesoscale Model for Improving the Predictability of Extreme Rainfall Frequency Passive Microwave Satelite Observations within a Mesoscale Model for Events in Developing Regions Prediction of debris-flow and flood of tharacteristics caused by outburst of glacial lake [12014] A Malli Taki 1-5 Appangal Mesoscale Basingal Mydological Observation and Hydraulic Analysis using Hydological Observation and Hydraulic Analysis in Data Sparse Basins	role of dams in historical droughts with standardized indices a standardized indices. Drought assessment in the Pampanga River Drought assessment in the Pampanga River basin, the Philippines - Part 2: A comparative basin discharge simulation of a distributed hydrologic and part 2: A carried a quantification - Hydrologic sensitivity of flood runoff and inundation? 2011 Thailand flood in the Chao Phydrologic sensitivity of flood runoff and inundation? 2011 Thailand flood inundation? 2011 Thailand flood for Events in Poweloginity externe Rainfall Events in Poweloging Regions Prediction of debris-flow and flood for Innacteristics caused by outburst of glacial lake [Input 2] The Philippines of Assimilating Phenomena [Input 3] The Phenomena [Input 4] The Philippines Caused by outburst of glacial clave flood and flood fl	role of dams in historical droughts with standardized indices a standardized indices. Drought assessment in the Pampanga River Drought assessment in the Pampanga River basin, the Philippines - Part 2: A comparative basin discharge simulation of a distributed hydrologic landed on global scale for the hazard quantification of activity of flood runoff and inundation? 2011 Thailand floods in the Chao Phydrologic sensitivity of flood runoff and inundation? 2011 Thailand flood for inundation? 2011 Thailand flood for flood floods and the Prediction of debris flow and flood for inproving the Prediction of debris flow and flood for flower stands floods and flood flower and the Prediction of debris flow and flood flower activity of flood and flower stands flower stands floods flower stands flower f	role of dams in historical droughts with standardized indices is tandardized indices. Drought assessment in the Pampanga River brought assessment in the Pampanga River basin, the Philippines - Part 2: A comparative SPI approach for quantifying climate change hazards. River discharge simulation of a distributed hydrological model on global scale for the hazard quantification. Hydrologica programmer and properturities of Assimilating Multi-Frequency Passive Microwave Satellite Observations within a Mesoscale Model for Events in Developing Regions Prediction of debrie-Tlow and flood characteristics caused by outburst of glacial lake Improving the Predictability of Extreme Rainfall Events in Developing Regions Prediction of debrie-Tlow and flood characteristics caused by outburst of glacial lake Improving the Predictability of Extreme Rainfall Events in Developing Regions Prediction of debrie-Tlow and flood characteristics caused by outburst of glacial lake Integrated Approach of Inundation Analysis using Hydrological Observation and Hydraulic Analysis in Data Sparse Basins. A comparative SPI approach for qualifying hydrological Observation and reducing absins. A comparative SPI approach for qualifying historical and or reging deoughts in the Pampanga River basin. Publicas Survivor Basins. Drought assessment in the Pampanga River basin, the Philippines - Part 3: Evaluating climate change impacts on dam infrastructure with standardized indices
23 Agraphy Propries 24 Cons Interes 25 Infra Propries Infra Infra Infra Propries Infra Inf	Drot basii role		27 SPI is partial to the partial to	3. Abstract	3. Abstract	3. Abstract	3. Abstract							3. Abstract	3 Abstract

Exercise of the control of the con	Effectiveness of water infrastructure for river flood management: Part 1 - Flood Hazard Assessment using hydrological models in Bangladesh	0	Gusyev M.A.	Kwak Y.	Khairul I.	Arifuzzaman B.	Magome J.	Oral Presentation at the 26th IUGG General Assembly 2015				
Transion   David   Control   David   Da	Effectiveness of Water Infrastructure for River Flood Management: Part 2 – Flood Risk Assessment and Changes in Bangladesh	4	śwak Y.	Gusyev M.A.,	Arifuzzaman B.	Khairul I.	Iwami Y.	Poster at the 26th IUGG General Assembly 2015				
Transis   Taulin's	Rainfall-Runoff-Inundation Modeling and Sensitivity Analysis of Flooding in Asian Monsoon River Basins.	F 83	Fakahiro Sayama	Shun Kudo	Yusuke Yamazaki	Yoichi Iwami		Asia Oceania Geosciences Society (AOGS), 12th Annual Meeting	Asia Oceania Geosciences Society AOGS2015			
Totokii   Majerous   Outside   Majerous   Outside   Majerous   Outside		נ		Takahiro Sayama	Yoichi Iwami			Asia Oceania Geosciences Society (AOGS), 12th Annual Meeting	Asia Oceania Geosciences Society AOGS2015			
Abachivo   Dimitida   Shun Kado   Yadoh Jasam   Ada Oceana Geocineta Scotty (AOGS) Ann Coanis Geocinetee   11   11   12   12   13   14   14   14   14   14   14   14	Dynamical Downscaling and Bias Correction of Rainfall in the Pampanga Basin, Philippines, for Flood Risk Change on Global Warming	ני	Fomoki Jshiyama	Mamoru Miyamoto	Akira Hasegawa	Yoichi Iwami		Asia Oceania Geosciences Society (AOGS), 12th Annual Meeting	Asia Oceania Geosciences Society AOGS2015			
1.	Understanding the sensitivity of river bathymetry in inundation analysis	*		Duminda Perera	Shun Kudo	Yoichi Iwami		Asia Oceania Geosciences Society (AOGS), 12th Annual Meeting	Asia Oceania Geosciences Society AOGS2015			
Marko MAGINA   Nature   NAGINA   Nature   NAGINA   Nature   NAGINA   Nature   NAGINA   Nature   Nature   NAGINA   Nature   Na	メコン川の流水抵抗を踏まえた流量の推定		工藤俊	萬矢敦啓	小関博司	岩見洋一	中津川郡	第23回地球環境シンポジウム講演集	土木学会		11	16
	Characteristics of fluvial landforms and floods in the Pampanga River basin, central Luzon		Vaoko NAGUMO	Hisaya SAWANO					XIX INQUA Congress		T00182	
大原美保   Arith 1	ルソン島中部における洪水常襲地帯の浸水特性 に応じた地域区分	162	有雲直子	大原美保	バドリ・バクタ・ シュレスタ	澤野久弥		日本地理学会発表要旨集	日本地理学会	88	194	
EDP Peres   Yuami   YChida   M. Stewart   Y. Yamazaki   K. Kashiwaya   WESO Workship on the Strategic Congress Yuami   YChida   WESO Workship on the Strategic Congress on Land Undergonder Morganic and Munaging   West Conference on Water Undersity Conference on Undersity Conference on Undersity Confere	洪水常襲地帯における洪水災害対応シナリオ作 成手法の提案 - フィリピン共和国 パンパンガ川流域での取り組み-	K	美保	バドリ・バクタ・ シュレスタ	南雲直子	澤野久弥		第70回土木学会年次学術講演会講演概要 集	土木学会		477	478
E.D.P.Perera   Y.Juami   Y.Drida   M. Stewart   Y. Yamazaki   K. Kashiwaya   U. M. Stewart   Y. Yamazaki   K. Kashiwaya   Surengthemy for South-South   North-South	災害リスクの不確実性に対する統合洪水管理に 関する考察		村瀬勝彦					第70回土木学会年次学術講演会講演概要 集	土木学会	П-205	409	410
Gusyav MA   U   M. Stewart   Y. Yamazaki   K. Kashiwaya   Nuestraterior for Modelling and Managing   Looperstone or Land Use   Looperstone or Lan	Point and Non-point Source Pollution Assessment Study	3		YIwami	Y.Chida			Unesco International Scientific Symposium				
大原美保   海野久弥   小林亘   YOhida   And Water Conference on Land Ube and Water Conference on Land Ube and Water Conference on Land Ube and Water Conference on Water University Technology Malaysia   日本地震工学会・大会一2015梗張集   日本地震工学会   日本地震工作会   日本地震工作会   日本地震工作会   日本地震工作会   日本地震工作会   日本地震工作会   日本地震工作会   日本地工学会   日本地震工作会   日本地震工作会   日本地震工作会   日本地工学会   日本中工学会   日本地工学会   日本地工学会   日本地工学会   日本地工学会   日本地工学会   日本地工学会   日本地工学会   日本地工学会   日本中工学会   日本地工学会   日本中工学会   日本中工学会   日本中工学会   日本中工学会   日本中工学会   日本中工学会   日本中工学会会   日本中工学会会   日本中工学会会会会会会会会会会会会会会会会会会会会会会会会会会会会会会会会会会会会	Drought assessment using tritium river water measurements for existing dam infrastructure in the Ishikari River basin, Japan	0	ev M.A	U. Morgenstern	M. Stewart	Y. Yamazaki	K. Kashiwaya	UNESCO Workshop on the Strategic Strengthening for South-South Cooperation for Modelling and Managing Hydro-Hazards				
# 2	River runoff and nitrate loading simulation for the land use changes in the Takasaki River basin in Chiba,Japan	ш	E.D.P.Perera	Y.Iwami	Y.Chida			2nd International Conference on Land Use and Water Quality-Agriculture Production and Environment				
a	巨大都市で想定される水害の現状と課題		大原美保	澤野久弥	小林亘			日本地震工学会・大会ー2015梗概集	日本地震工学会	11		
宮本守     岩見洋一     Lariyah Mohd     Manoru     Resources (JONR-2015), 24-25 November Resources (JONR-2015), 24-25 November Ayanoto       Manoru     Yockin İwami     Sidek     Minoru Kamoto     Minoru Kamoto     Morld Engineering Conference and Morld Engineering Conference and Morld Engineering Conference and Tokuneering Sowano       Manoru     Takehiro     Sayama     Yockin İwami     Hidehiro       Sayama     Judektro     Yolchi İwami     Yolchi İwami     Yolchi İwami       Morimasa     Yolchi İwami     Yolchi İwami     Yolchi İwami     December 4, 2015 McXoto       Morimasa     Yolchi İwami     Yolchi İwami     December 4, 2015 McXoto       Morimasa     Yolchi İwami     Se-December 4, 2015 McXoto       Morimasa     Yolchi İwami     Se-December 4, 2015 McXoto       Morimasa     Yolchi İwami     Exhibitor       Tsuda     Y. Iwami	パングラデシュ共和国の広域洪水及び水田被害	July.			Yoichi Iwami			日本リモートセンシング学会第59回学術講 演会論文集	日本リモートセンシング学会		19	62
	USABILITY ON DIFFERENT TYPES OF RAINFALL DATA FOR FLOOD FORECASTING AND CHARACTERISTICS OF THE 2014 FLOOD IN THE KELANTAN RIVER BASIN, MALAYSIA	[1.2]		岩見洋一 Yoichi Iwami	Lariyah Mohd Sidek			The 3rd International Conference on Water Resources (10WR-2015), 24-25 November 2015, Langkawi, Malaysia	University Technology Malaysia (UTM), DID			
-         佐山敬洋         工藤俊         山崎祐介         岩原洋         World Engineering Conference and Table To Visible IMami         Monitor 2015 WECK, Kyoto (November Savana Sav	International Flood Initiative activities toward robustness for flood management	K 2 2		岩見洋一 Yoichi Iwami	澤野久弥 Hisaya Sawano		加本実 Minoru Kamoto	World Engineering Conference and Cenvention 2015 WECC_Kyoto (November 28-December 4, 2015, Kyoto)	World Federation of Engineering Organizations			
非日守正     津田守正     岩泉洋一     The 6th IMA-ASPIRE Conference & Exhibition 20-24 September 2015 Beijing.       Supply     Norimasa     Yokhi Imami     American Sumption     The 6th IMA-ASPIRE Conference and Exhibition	Large scale flood predictions using a Rainfall— Runoff-Inundation Model and satellite based information	1 T S		工藤俊 Shun Kudo	山﨑祐介 Yusuke Yamazaki	岩見洋一 Yoichi Iwami		World Engineering Conference and Cenvention 2015 WECC_Kyoto (November 28-December 4, 2015, Kyoto)	World Federation of Engineering Organizations			
ater consumption Morimasa Y. Iwami Tsuda	Estimation of daily sectoral water consumption from monthly data during water supply restrictions	04 <b>&amp;</b> F		岩見洋一 Yoichi Iwami				The 6th IWA-ASPIRE Conference & Exhibition, 20-24 September 2015 Beijing, China	the International Water Association			
	Estimation of daily household water consumption during water supply restrictions	V L	Morimasa Isuda	Y. Iwami				The 6th IWA-ASPIRE Conference and Exhibition				

NH51E -1955	C23C-	2000	H13l- 1694	H131- 11994 NH13C -1950	H131- 1694 1694 1950 1950 1355	H131- 1694 1894 1950 1950 1355	H131- H694 NH13C -1950 H51A- 1355 370 75 81	H131- 1894 1994 1950 1950 1355 75	H131- 1894 H131- 1950 75 75	H131- 1894 1950 1950 1355 75	H131- 1894 1950 1950 1355 131 1	H131- H131- H514- H5160 1350 370 83
American Geophysical Union (AGU)	American Geophysical Union (AGU)	A contract of the contract of	(AGU)	American Geophysical Union (AGU) American Geophysical Union (AGU)							(AGU) American Geophysical Union (AGU) American Geophysical Union (AGU) American Geophysical Union Ame	(AGU) American Geophysical Union (AGU) American Geophysical Union (AGU) American Geophysical Union (AGU) LEAR
American Geophysical Union (AGU) Fall Meeting2015 Abstract	American Geophysical Union (AGU) Fall Mecting2015 Abstract	American Geophysical Union (AGU) Fall Meeting2015 Poster Adstract		American Geophysical Union (AGU) Fall Meeting2015 Poster Adstract	American Geophysical Union (AGU) Fall Meeting2015 Poster Adstract American Geophysical Union (AGU) Fall Meeting2015 Poster Adstract	American Geophysical Union (AQU) Fall Meeting2015 Poster Adstract American Geophysical Union (AQU) Fall Meeting2015 Poster Adstract AGU Fall Meeting 14-18 December 2015, San Francisco, USA	American Geophysical Union (AGU) Fall Meeting2015 Poster Adstract American Geophysical Union (AGU) Fall Meeting2015 Poster Adstract AGU Fall Meeting 14–18 December 2015, San Francisco, USA	American Geophysical Union (AQU) Fall Meeting2015 Poster Adstract American Geophysical Union (AQU) Fall Meeting2015 Poster Adstract Advanced Addract Adstract Adstract Adstract Advanced Advance	American Geophysical Union (AGU) Fall Meeting2015 Poster Adstract American Geophysical Union (AGU) Fall Meeting2015 Poster Adstract AGU Fall Meeting 14-18 December 2015, San Francisco, USA Proceedings of IAHS 2015 Proceedings of IAHS 2015 Proceedings of the 9th symposium of the RCEM 2015	American Geophysical Union (AGU) Fall Meeting2015 Poster Adstract American Geophysical Union (AGU) Fall Meeting2015 Poster Adstract Agus	American Geophysical Union (AGU) Fall Meeting2015 Poster Adstract American Geophysical Union (AGU) Fall Meeting2015 Poster Adstract AGU Fall Meeting2015 Poster Adstract AGU Fall Meeting 14-18 December 2015. San Francisco. USA Proceedings of IAHS 2015 Proceedings of IAHS 2015 Proceedings of the 9th symposium of the Symposium AXX·X资源学会誌	American Geophysical Union (AGU) Fall Meeting2015 Poster Adstract American Geophysical Union (AGU) Fall Meeting2015 Poster Adstract Advancedings of IAHS 2015 Proceedings of IAHS 2015 Proceedings of the 9th symposium of the RCEM 2015  **X**-*******************************
∢Σ		Kashiwaya K. M	1.	Α×	∢Σ ∢≥	<b>4Σ 4</b> Σ <b>4</b> ω	A A A A Bawano, J. S. S. S. K. Takeuchi			7		3
	Akira Hasegawa Morimasa Tsuda Yoshihiro Asaoka,	Yamazaki Y.		Takeuchi K.	Takeuchi K. M. Masood	Takeuchi K. M. Masood	Takeuchi K. M. Masood M. Masood Md. Bhuyan Arfuzzaman					
Jonggeol Park Yoichi Iwami	Akira Hasegawa	Stewart M.K.		Hasegawa A.	Hasegawa A. Magome J.							
	Tsuyoshi Kinouchi	Morgenstern U.		Gusyev M.,	Gusyev M	Gusyev M Gusyev M. 小池袋雄 Toshio Koike	Gusyev M., Gusyev M. 小池俊蘿 Toshio Koike Kwak Y.	Gusyev M. Gusyev M. Jv:池俊雄 Toshio Koike Kwak Y. Gusyev M.A.	Gusyev M Gusyev M. 小治俊雄 Toshlo Koike Kwak Y. Gusyev M.A.	Gusyev M. Gusyev M. Toshio Koike Kwak Y. Gusyev M.A. A Yorozuya	Gusyev M. Gusyev M. Toshio Koike Kwak Y. Gusyev M.A. A. Yorozuya	Gusyev M. Gusyev M. Toshio Koike Kwak Y. Gusyev M.A. A. Yorozuya
Youngjoo Kwak	Tong Liu	Gusyev M.A.	Magome J.		Takeuchi K.	Takeuchi K. 村瀬勝彦 Masahiko Murase	Takeuchi K. 村瀬勝彦 Masahiko Murase Gusyev M.	Takeuchi K. 村難勝摩 Masahiko Murase Gusyev M.	Takeuchi K. 村瀬勝尊 Masahiko Murase Gusyev M. Kwak Y.	Takeuchi K. 村蘇聯商 Masahiko Murase Gusyev M. Kwak Y. R. K. Biswas	Takeuchi K. 村藤駿商 Massahiko Murase Gusyev M. Kwak Y. R. K. Biswas	Takeuchi K. 杜基聯爾 Massahiko Murase Gusyev M. Kwak Y. Kwak Y. R. K. Biswas D. A. A. A. A. A. A. A. A. A. A. A. A. A.
Large-scale Flood Monitoring: Where is the most exposed to large flood in Asia?	Generation of the relationship between glacier area and volume for a tropical glacier in Bolivian Andes	Drought assessment using tritium river water measurements for existing dam infrastructure in the Ishikari River basin, Japan	Global Hydrological Hazard Evaluation System (Global BTOP) Using Distributed Hydrological Model	i and an an an an an an an an an an an an an	incon Global Floods and Droughts Simulation to Support International Flood Initative and International Drought Initiative of the UNESCO International Hydrological Program.	Global Floods and Droughts Simulation to Support International Floods Initiative and International Drought Initiative of the UNESCO International Hydrological Program.  New mechanism under International Flood Initiative toward robustness for flood management in the Asia Pacific region	incoan Global Floods and Droughts Simulation to Support International Flood Initiative and International Drought Initiative of the UNESCO International Hydrological Program. New mechanism under International Flood Initiative toward robustness for flood management in the Asia Pacific region Effectiveness of Water infrastructure for river flood management. Part 1 - Flood Hazard Assessment Lsing hydrological models in	Global Floods and Droughts Simulation to Support International Flood Initiative and International Droughts Initiative or the UNESCO International Projects in Thermational Hydrological Program.  New mechanism under International Flood Initiative toward robustness for flood management in the Asia Posific region.  Effectiveness of Water infrastructure for river flood management Part 1 – Flood Hazard Assessment using hydrological models in Effectiveness of Water Infrastructure for River Effectiveness of Water Infrastructure for River Flood Management: Part 2 – Flood Risk Assessment and Changes in Bangladesh.	Global Floods and Droughts Simulation to Support International Flood hitetive and International Droughts Inflictave of the UNESCO International Droughts Inflictave of the UNESCO International Hydrological Program.  New mechanism under International Flood Intilative toward robustness for flood management in the Asia Pacific region  Effectiveness of Water infrastructure for river flood management: Part 1 – Flood Hazard Assessment using hydrological models in Bangladesh. Flood Management: Part 2 – Flood Risk Assessment and Changes in Bangladesh. Flood Management: Part 2 – Flood Risk Assessment and Changes in Bangladesh. Formation and migration of sandbars in suspended sediment dominated Brahmaputra River.	Global Floods and Droughts Simulation to Support International Flood Initiative and International Productive of the UNESCO International Productive of the UNESCO International Productional Flood Initiative toward robustness for flood management in the Asia Pacific region Assessment using hydrological models in Bangladesh. Effectiveness of Water Infrastructure for river flood management: Part 1 – Flood Hazard Assessment using hydrological models in Effectiveness of Water Infrastructure for River Flood Management: Part 2 – Flood Risk Assessment and Changes in Bangladesh. Formation and migration of sandbars in Suspended sediment dominated Britmaputra River Suspended Sediment dominated Britmaputra River Suspended Sediment dominated Definition Dominated Dominated Dominated River Dominated Britmaputra River Suspended Sediment dominated Definition Dominated River Robert Republic Republic SEDIMENT DOMINATED BRAHMAPUTRA RIVER	moods (Jobal Floods and Droughts Simulation to Support International Floods in International Flood inflative and International Plought Inflative of the UNESCO International Plought Inflative of the UNESCO Initiative toward robustness for flood management to the Asia Pacific region anagement to the Asia Pacific region Asia Pacific region anagement that Part 1 - Flood Hazard Assessment using hydrological models in Effectiveness of Water infrastructure for river flood Management. Part 1 - Flood Risk Assessment taing hydrological models in Effectiveness of Water Infrastructure for River Flood Management. Part 2 - Flood Risk Assessment and Changes in Bangladesh.  Effectiveness of Water Infrastructure for River Flood Management 1 Part 2 - Flood Risk Assessment and Changes in Bangladesh.  Formation and migration of sandbars in suspended sediment dominated Brahmaputra River STUDY ON SANDBAR FORMATION AND MIGRATION IN THE SUSPENDED SEDIMENT DOMINATED BRAHMAPUTRA RIVER	mootor floods and Droughts Simulation to Support International Flood Inflative and International Flood Inflative and International Plought Inflative of the UNESCO International Plought Inflative of the UNESCO International Plought Inflative toward robustness for flood Inflative toward robustness for flood Inflative toward robustness for flood management in the Asia Pocific region Effectiveness of Water infrastructure for river flood management Part 1 - Flood Hazard Assessment using hydrological models in Effectiveness of Water Infrastructure for River Flood Management Part 2 - Flood Risk Assessment and Changes in Bangladesh. Effectiveness of Water Infrastructure for River Flood Management and Changes in Bangladesh. Formation and migration of sandbars in suspended sediment dominated Brahmaputra STUDY ON SANUBAR FORMATION AND MIGRATION IN THE SUSPENDED SEDIMENT DOMINATED BRAHMAPUTRA RIVER  2013-2014 修士課程「防災政策プログラム 水災電号」スクマネジメントコース」実施報告書
	~ ~		~ ~		1	1		, , , , , , , , , , , , , , , , , , , ,	, , , , , , , , , , , , , , , , , , , ,	, , , , , , , , , , , , , , , , , , , ,	4. Article.	Note
64	65	99	29		89	68	70	70 71 72	70 71 71 72 73	71 72 73 74 74 74	70 71 72 72 74 74 75 75	70 71 72 72 75 76 76 76 76 76 76 76 76 76 76 76 76 76

#### **UNESCO-related activities**

1. Participations in meetings related to UNESCO and UNESCO-IHP Prof. Koike, Director, and Prof. Takeuchi, Advisor, have joined in the following meetings;

Year	Date	Title	Organizer	Venue	Attendance from ICHARM
2014	① 16-17 June ② 18-20 June	①11th UNESCO/IAHS Kovacs Colloquium ②21st session of the IHP Intergovernmental Council	①UNESCO/IAHS Kovacs Colloquium ②UNESCO IHP	Paris, France	Prof. Takeushi, Advisor
2015	4-5 March	Regional Dialogue on Sustainability Science Policy to Support the Post-2015 Development Agenda	UNESCO IHP RSC for Southeast Asia and the Pacific	Kuala Lumpur, Malaysia	Prof. Takeushi, Advisor
2015	14-Apr	Panelists of Drought Session in WWF7 "Advances in Drought Analysis Tools and Coping Strategies"	Coordinator: RCUWM Co-Coordinator: IWHR)	Daegu, Republic of Korea	Prof. Koike, Director
2015	16-Apr	High-Level Panel 'Water Security and Sustainable Development: Co-operation among Disciplines and Stakeholders'	UNESCO IHD/IHP	Daegu, Republic of Korea	Prof. Takeushi, Advisor
2015	13-14 June	International Drought Initiative (IDI) Expert Group	RCUWM	Tehran, Iran	Prof. Koike, Director
2015	19-22 October	The 23rd IHP Regional Steering Committee Meeting for Southeast Asia and the Pacific, UNESCO-IHP	UNESCO IHP RSC for Southeast Asia and the Pacific	Medan, Indonesia	Prof. Takeushi, Advisor

2. Collaboration with other UNESCO institutes/ centres

Prof. Koike, Director, is appointed as a member of the following UNESCO category 2 institutes and joined the following governing board;

- International Centre for Water Resources and Global Change in Koblenz, Germany 9 June, 2015 Governing Board Meeting
- Regional Centre for Training and Water Studies of Arid and Semiarid Zones (RCTWS) in Egypt

27 Feb, 2016, Governing Board Meeting (by Advisor Takeuchi on behalf of Director)