TSUNAMI COUNTERMEASURES: An Action Plan for Indonesia

Wisyanto Weka Mahardi Teuku Alvisyahrin Juriono

ICHARM / PWRI- Tsukuba, Japan, July 9, 2008

Major countermeasures improvement post 2004 Indian Ocean Tsunami

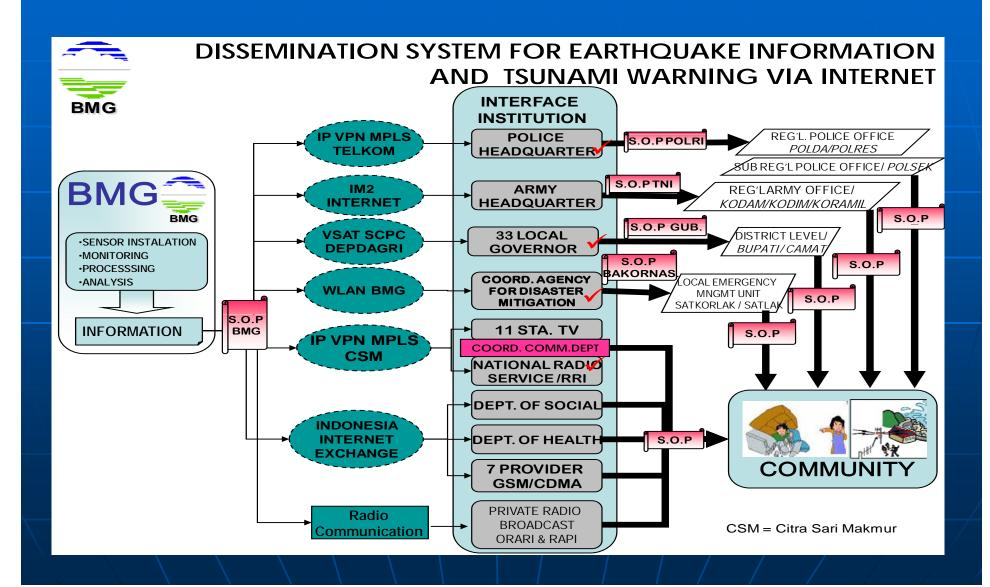
- Installing DART Buoy for early warning system
- Established Disaster Management National Board
- Local Disaster Management Board
- Allocated budget for disaster management: to anticipate an expanding budget requirement. example, by February 2007 had expended 3 billion \$ (130% budget in year).
- Collaboration among institutions, ex. Meteorological and Geophysical Agency with University conducting tsunami simulation (still insufficient, <10 min)

- Inserting knowledge of disaster information in sermons at mosques, churches and other religious service places
- Problem in human relief distribution, using cluster approach (Pakistan (2005) and Yogyakarta (2006)
- self-help, mutual support and public assistance, according to the type of disaster
 - Earthquake (without tsunami), less killed comparing to injured (self-help and mutual support dominantly), Kobe Earthquake self help 70%, mutual support 20% and public ass. 10%
 - Government encourages society not to depend on public assistance.

Legislation:

- Prior to the 2004 Indian Ocean Tsunami, Countermeasure efforts in Indonesia were responsive and reactive in nature: Focus only on post-disaster rehabilitation and reconstruction
- Disaster Management Act No. 24, 2007: RESPONSIBILITIES AND POWER, Article 5, 'Government and regional government are responsible for organization of disaster management.
- article 9. National government delegate authority to provincial government and district/municipality to stipulate disaster management policies in its territory that are aligned with regional development policies
- Presidential regulation, No. 8, 2008. article 2, national disaster management agency stipulates disaster management efforts which include disaster prevention, emergency response, and rehabilitation and reconstruction process
- Governmental Regulation, No. 21, article 21, 2008, in time of a disaster, emergency response effort is controlled by chief of National Disaster Management Agency (NDMA)

Organization:



c. Structural Measures

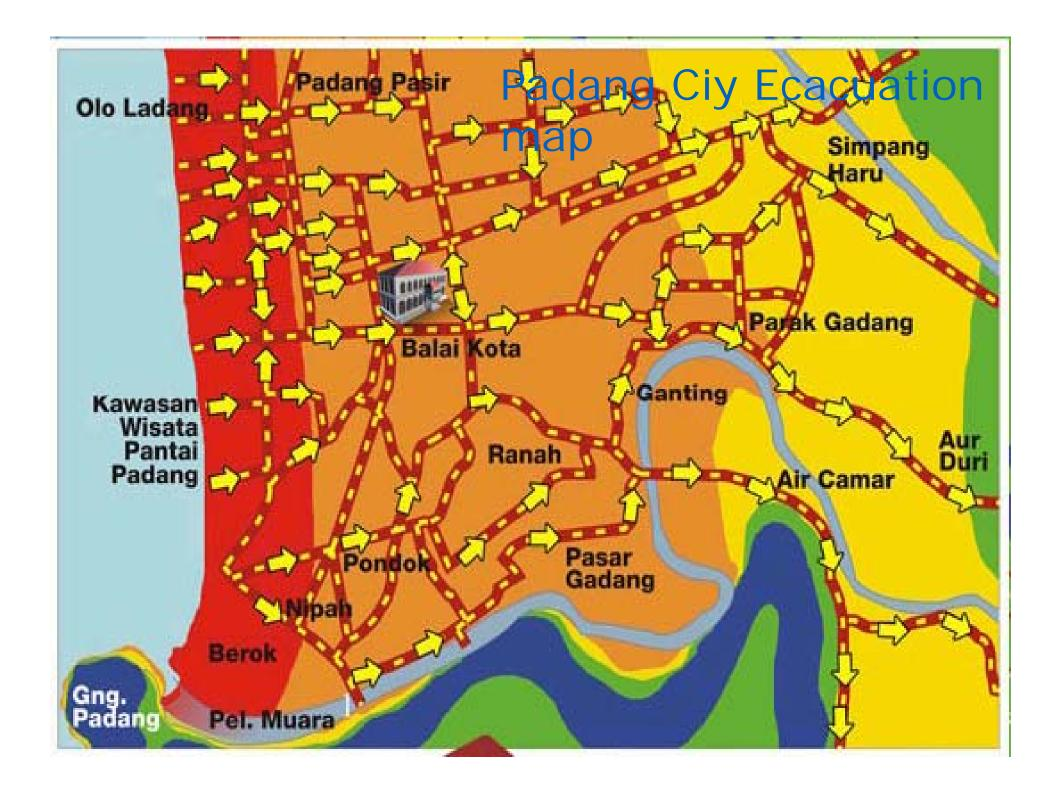
- The protection of coastal areas from tsunami in Indonesia → still not a high priority due to high costs of construction.
- Minimal Structural measures such as seawalls or breakwater exist in some areas mainly for minimizing abrasion purposes
- Coastal forest has been developed in some areas such as the west coast of Province of Nanggroe Aceh Darussalam (NAD) and west coast of Province of West Sumatera
- Coastal forest is more feasible to be implemented in Indonesia because of low cost and it generates community participation

D. Non-structural Measure

- Tsunami disaster Mitigation Plan
 National Action Plan 2006-2009 of Disaster Risk Reduction gives general guidance on disaster risk reduction implementation
- Evacuation Map
 - Some coastal cities, like Banda Aceh, Padang, Denpasar, Banten, → Disaster Hazard Maps have been developed

Information Dissemination

- Indonesian government has established central disaster warning office at Jakarta, ten regional offices cover the Indonesian archipelago.
- Public Awareness
 - Training
 - Drill
 - Exhibition



e. Restoration

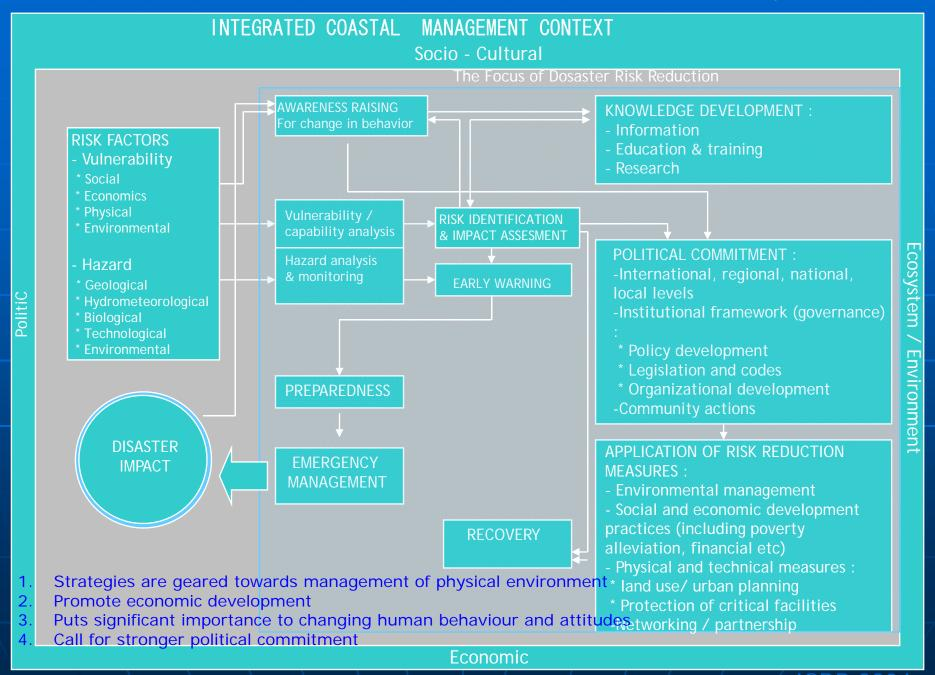
Based on tsunami disaster experience in Aceh 2004, if disaster impact is massive, government will establish a special agency for the rehabilitation and recovery such as the Agency for Rehabilitation and Reconstruction in Aceh. This agency has authority to execute all programs laid out by the central government, local government and donor institutions.

NAD - MCRMP REHABILITATION AND RECONSTRUCTION CONCEPT

The concept of NAD – MCRMP rehabilitation and reconstruction post tsunami disaster of marine affairs and fisheries sector, are :

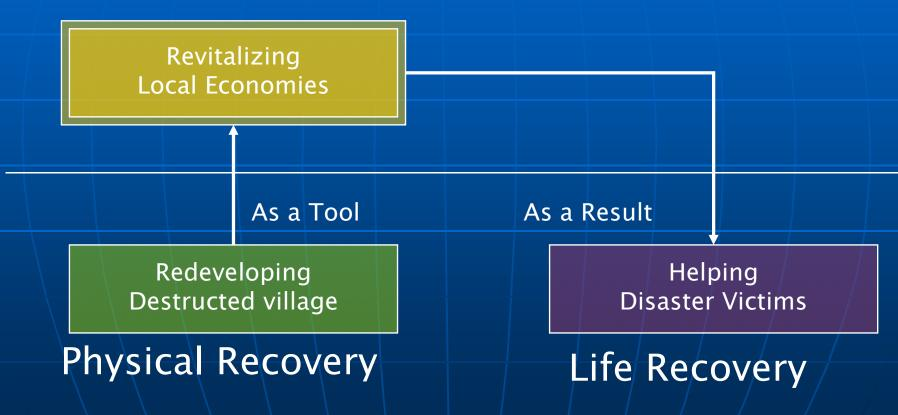
- Rehabilitation and reconstruction within disaster mitigation based
- Restructured Small scale catch fisheries
- Improvement of marine and fisheries resources management, including community based institution and technology management

WE APPLY DISASTER RISK REDUCTION FRAMEWORKFROM ISDR, 2004

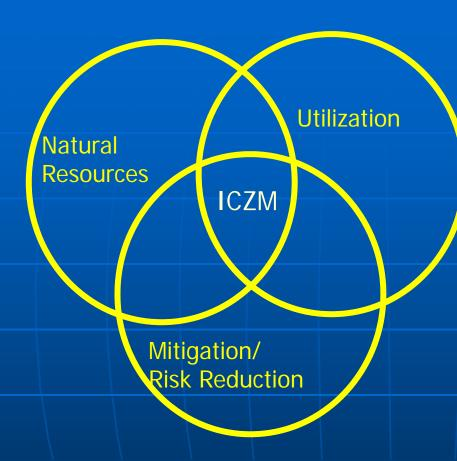


Integrated Recovery Plan with Three related Goals

Economic Recovery



INTEGRATED COASTAL ZONE MANAGMENT



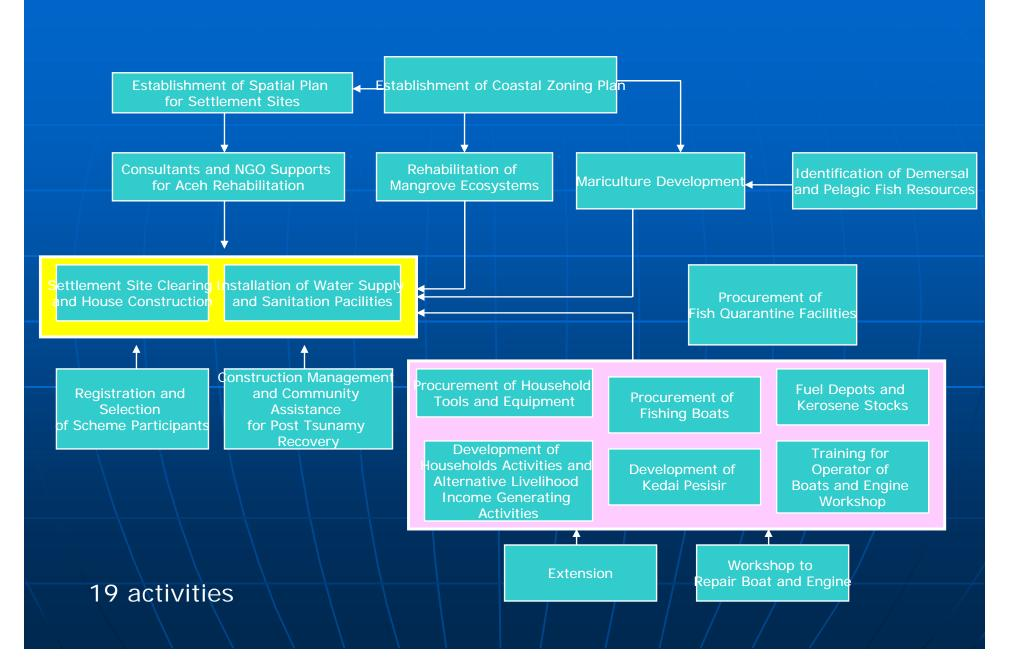
ICZM must address natural resources, utilization and disaster mitigation ICZM program has built-in components to address risk

reduction

ICZM process starts with the identification of issues, goals and objectives (strategic plan), establishment of zonation plan, formulation of management plan, and establishment of action plan

Integrated Coastal Zone Management (ICZM) is a <u>process</u> that unites government and the community, terrestrial and marine ecosystem, science and management, sectoral and public interests in preparing and implementing an integrated plan for the protection and development of coastal ecosystems and resources.

INTEGRATION OF ACTIVITIES



Education and Succession of disaster experience

Location of Activity; Banda Aceh,
 Padang City, Banten Province,
 Muemere City, Yogyakarta, Bengkulu
 City, Cilacap city










Strengths of Tsunami Countermeasures in Japan:

- Gov't and community members work hand in hand in the efforts
- Legislation: constantly evolving since 1940 -> Disaster updates
- Well established and networked Disaster Mgt Organizations:
 JMA, Local DMA, Fire Dept., Voluntary Community Disaster Org.
- Top-notch tsunami structures: Embankment, breakwater, Ts Gates
- Highlight: Nishiki Tower -> First public evac. Building in Japan
- Non-structural measures: Tsunami warning system, Disaster Education -> Inamura No Hi, museum, drills, historical memorials, hazard maps, signboards, etc.
- Disaster information / warning system: state of the art of communication technology: Miyako City, Owase City
- Funding: Gov't and local communities: -> Ohmisaki community escape route
- Research: PARI, PWRI / ICHARM, Universities -> Innovation









Weaknesses of Tsunami Countermeasures in Japan: STRENGTHS OUTWEIGH WEAKNESSES

- Signboards: Not available on some evacuation routes, too small, or incorrectly positioned; Lack of standardization: design, size, color, and positioning
- Building Code Compliance: some older buildings have not been retrofitted to meet current standards
- Tsunami Structures: a few areas along the coast -> Kii Penn.
 Have not been equipped with sufficient embankments; Approach route too dangerous, Messy Powerlines -> Owase City
- Disaster warning: Some people rely heavily on JMA's warning to evacuate, a few others choose to ignore warnings and make their own judgment call






2.2 The most impressive activity for tsunami disaster in Japan

- Concluded, Japanese Gov't really gives attention to the safety of his citizens, Also: Culture of Safety
- Fudai Watergate, built in 1973-1984, size 15.5m of height and 205 m of length
 - Operation by remote control
 - EQ greater than 2 of intensity scale, all staff will be there being on alert.
 - the J-alert, installed 70 speaker, 5 seconds before secondary wave coming.
 Considering travel time of tsunami wave in Owase just only 5 10 minutes,
 therefore this J-Alert information would be very important.
- Tsunami dynamics simulations
- Methodology of teaching, instrument for teaching and teaching materials for the elementary school (Hiro Elementary School

- Willingness of the community in making hazard map,
 embankments and evacuation routes by their own fund
 (example: 500 yen per household in Taro
- Case of Owase City: Tsunami disaster, September 2004,
 although the earthquake occurred at midnight (11.57 pm),
 80% residents evacuated safely
- Tsunami History: Inamura No Hi -> Hamaguchi Goryo



General Impression:



2.3. Differences between activities for tsunami disaster in Japan and those in Indonesia

Japan

Japan is very advanced in tsunami disaster mitigation including pre-and post-disaster measures, as well as recovery. Disaster information can be disseminated to citizen immediately, real time and on time by central and local authority.

Structural measures exist nearly in every tsunami-prone areas. Society awareness is very high; they actively participate in tsunami disaster management such as local hazard map production and evacuation map. Tsunami disaster issues are taught in elementary schools and are a part of the curriculum.

Indonesia

Based on tsunami disaster in Aceh 2004, Indonesia now still developed their mechanism for tsunami prevention and mitigation. Early warning system has been tried to develop under operation by Meteorological and Geophysical Agency (MGA). To protect coastal area, that has been already planted costal forest commonly using mangrove species. Tsunami awareness has been increased in local community. The government has tried to input tsunami program to curriculum school like elementary and junior high school.

Proposed activities

3.1. Problems of tsunami countermeasure in Indonesia

Coordination

We need to bridge the gap by one command center so we can define coordination mechanism among all stakeholders

Lack of coastal protection

Rehabilitation and conservation of coastal forest is a program we must adopt \rightarrow need people's participation

Tsunami Warning and Monitoring

we need training in operational aspects of tsunami warning systems to support and establish real-time regional and local seismic data acquisition, display and analysis

Tsunami Response and Emergency Preparedness

Assistance to develop tsunami response plans, exercises and drills to test preparedness, warnings dissemination mechanisms from national to local levels.

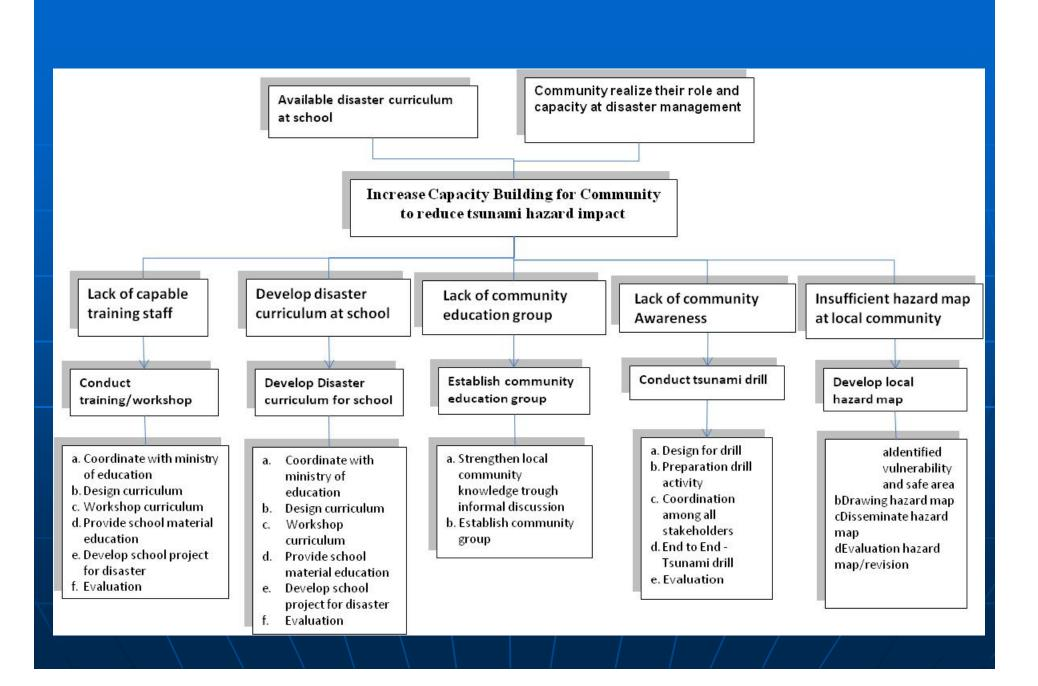
Tsunami Hazard and Risk map

some provinces and districts have developed training and software for numerical modeling to develop inundation maps and evaluate tsunami hazards and vulnerability

- Public Education and Community Preparedness
 - School can be one media to disseminate disaster information in community
- Evacuation structures

still at the consultation stage discussing the utilization of existing buildings as possible emergency buildings in case of tsunami

Action Plan



	/ / /	/ /		\ \	
Activities	In charge	July Aug.	Sep. Oct Nov	Dec Jan Feb	Mar. Apr. May June
1. Training/workshop	Indonesian • Local				
a. Training for local people b. Training for motivator disaster preparedness c. Training for teacher	Institute of government Ministry of education UNESCO				
d. School education support					
e. Drill at school level					
Establish community education group	Indonesian Institute of government science Indonesian				
a. Strengthen local community knowledge trough informal discussion	Red Cross				
b. Establish community group 3. Conduct end-to-end tsunami drill	Ministry of • Indonesian research and Institute of				
a. Design for drill	technology sciences Metrological & Geophysics				
b. Preparation drill activity c. Coordination among all stakeholders	Agency Local government Ministry of				
d. Tsunami drill	education etc				
e. Evaluation					
Activities	In charge	July Aug.	Sep. Oct Nov	Dec Jan Feb	Mar. Apr. May June
Develop Disaster curriculum for school a. Coordinate with ministry of education b. Design curriculum	Indonesian Institute of Sciences/LIPI (Lembaga Ilmu Pengetahuan Indonesia) • Ministry of Education • Local government				
c. Curriculum Workshop d. Provide school material					
education e. Develop school project for disaster Evaluation					
		\ \			

Thank you

Arigato gozaimasu!